

## United Kingdom March 29, 2020

## Mobility changes

Google prepared this report to help you and public health officials understand responses to social distancing guidance related to COVID-19. This report shouldn't be used for medical diagnostic, prognostic, or treatment purposes. It also isn't intended to be used for guidance on personal travel plans.

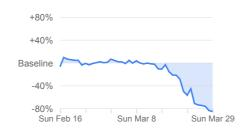
Location accuracy and the understanding of categorized places varies from region to region, so we don't recommend using this data to compare changes between countries, or between regions with different characteristics (e.g. rural versus urban areas).

We'll leave a region out of the report if we don't have statistically significant levels of data. To learn how we calculate these trends and preserve privacy, read About this data.

Retail & recreation

-85%

compared to baseline

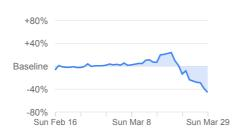


Mobility trends for places like restaurants, cafes, shopping centers, theme parks, museums, libraries, and movie theaters.

Grocery & pharmacy

-46%

compared to baseline

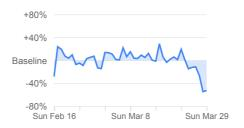


Mobility trends for places like grocery markets, food warehouses, farmers markets, specialty food shops, drug stores, and pharmacies.

**Parks** 

-52%

compared to baseline

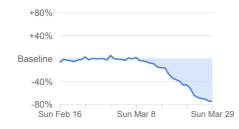


Mobility trends for places like national parks, public beaches, marinas, dog parks, plazas, and public gardens.

Transit stations

-75%

compared to baseline

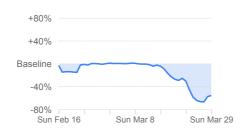


Mobility trends for places like public transport hubs such as subway, bus, and train stations.

Workplaces

-55%

compared to baseline

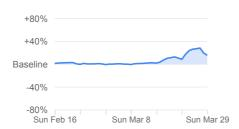


Mobility trends for places of work.

Residential

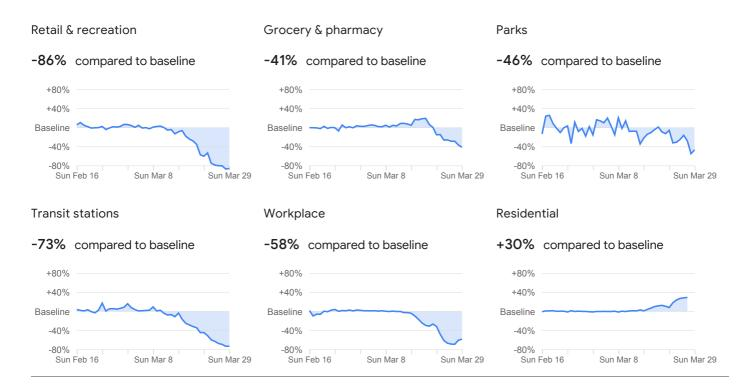
+15%

compared to baseline

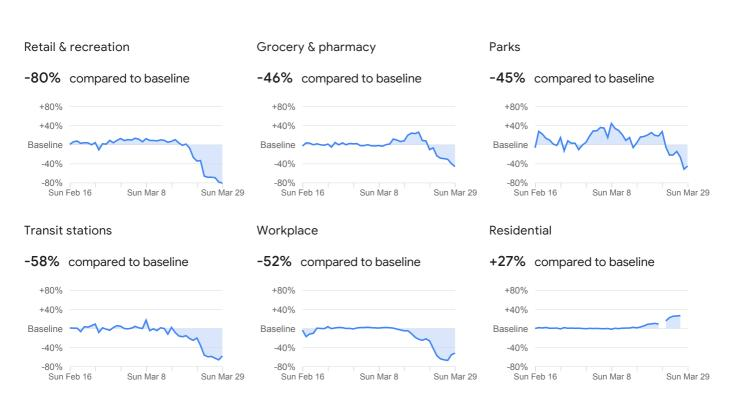


Mobility trends for places of residence.

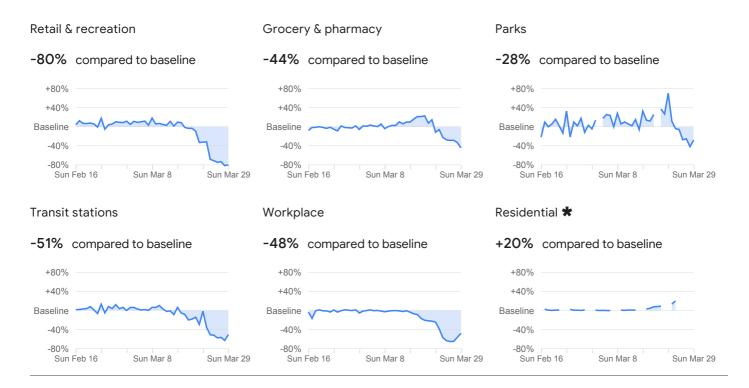
### Aberdeen City



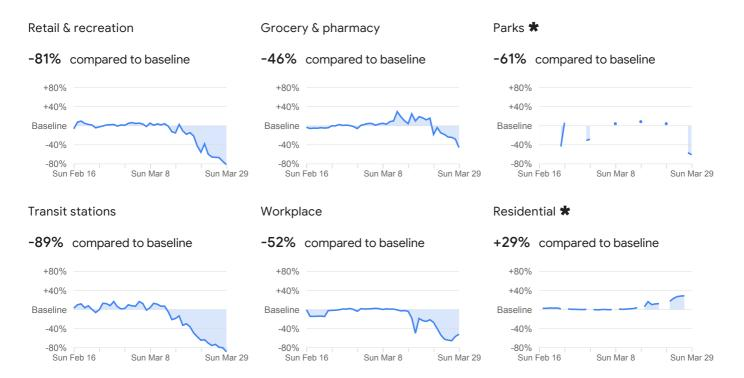
### **Aberdeenshire**



### Angus council

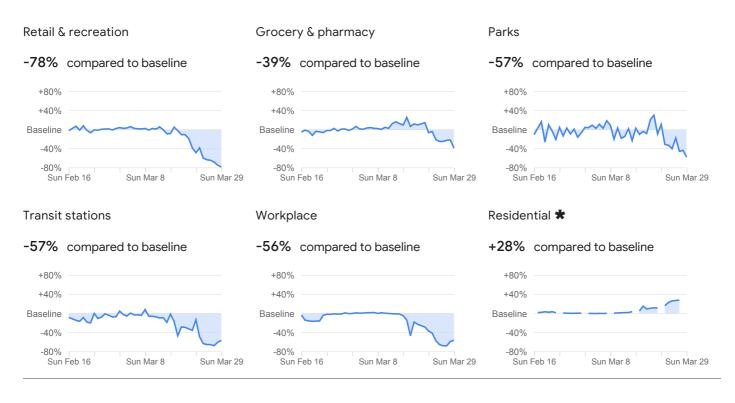


## Antrim And Newtownabbey

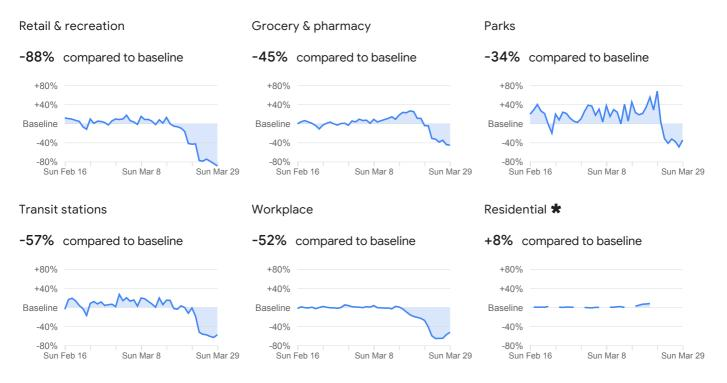


<sup>\*</sup> **Not enough data for this date**: Currently, there is not enough data to provide a complete analysis of this place. Google needs a significant volume of data to generate an aggregated and anonymous view of trends.

### Ards And North Down

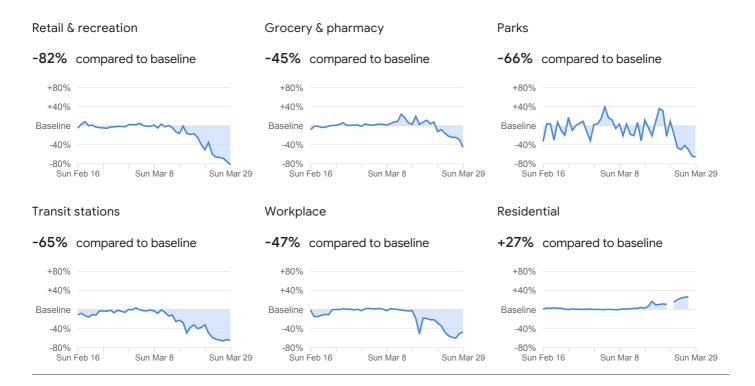


# Argyll and Bute Council

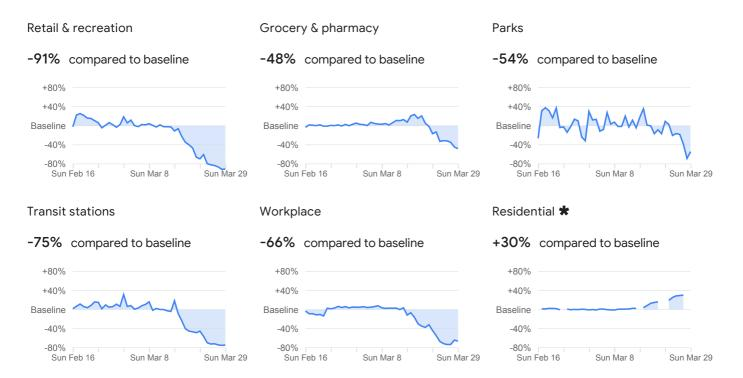


<sup>\*</sup> **Not enough data for this date**: Currently, there is not enough data to provide a complete analysis of this place. Google needs a significant volume of data to generate an aggregated and anonymous view of trends.

### Armagh City and Banbridge And Craigavon

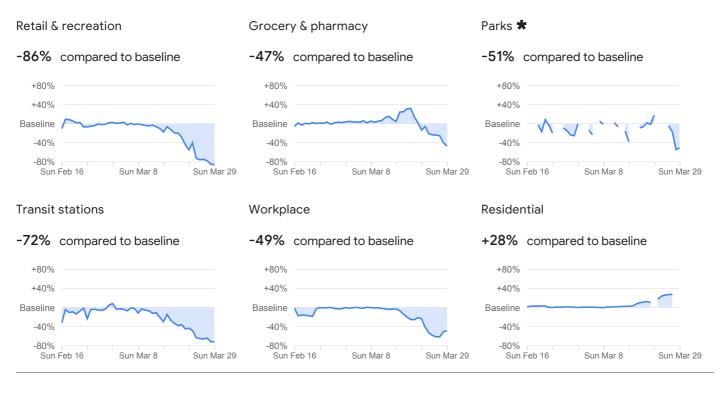


### Bath and North East Somerset

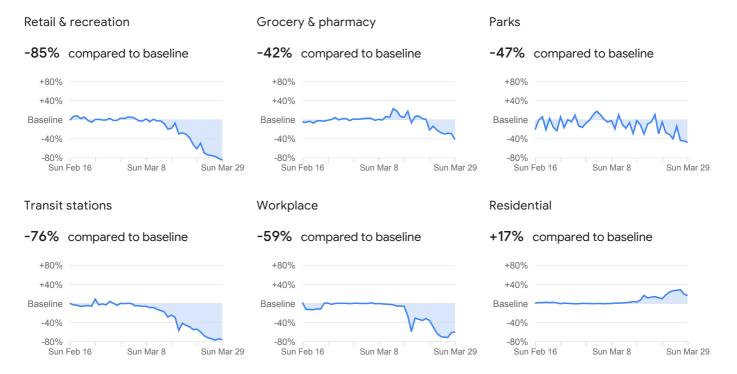


<sup>\*</sup> **Not enough data for this date**: Currently, there is not enough data to provide a complete analysis of this place. Google needs a significant volume of data to generate an aggregated and anonymous view of trends.

### **Bedford**

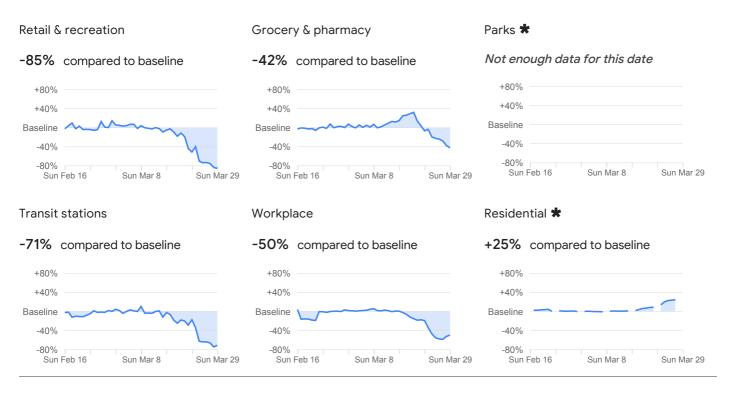


### **Belfast**

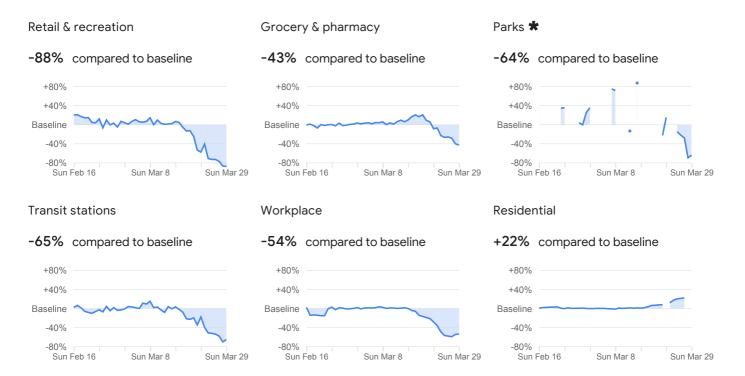


<sup>\*</sup> **Not enough data for this date**: Currently, there is not enough data to provide a complete analysis of this place. Google needs a significant volume of data to generate an aggregated and anonymous view of trends.

### Blackburn with Darwen

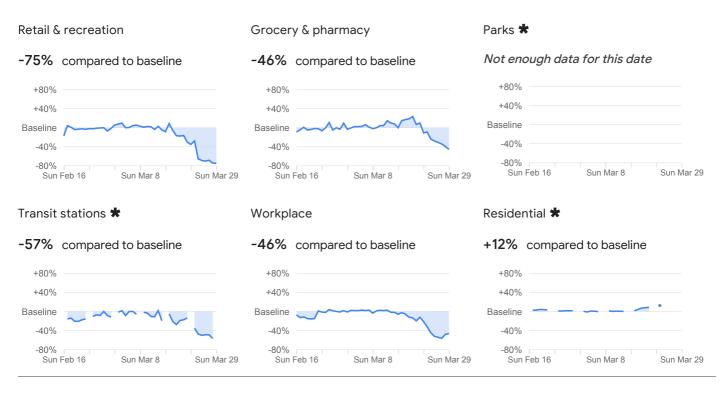


### Blackpool

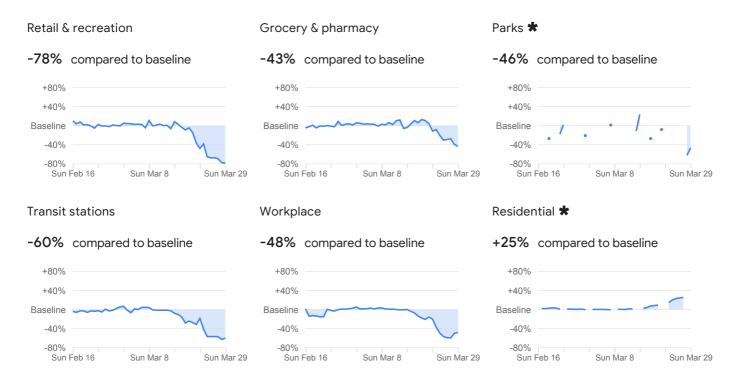


<sup>\*</sup> **Not enough data for this date**: Currently, there is not enough data to provide a complete analysis of this place. Google needs a significant volume of data to generate an aggregated and anonymous view of trends.

#### Blaenau Gwent

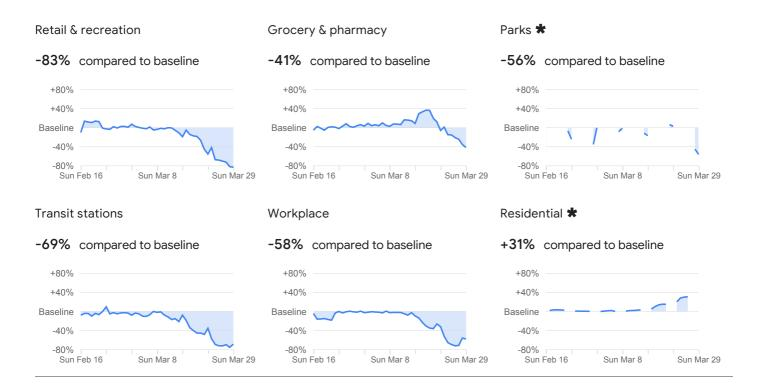


## Borough of Halton

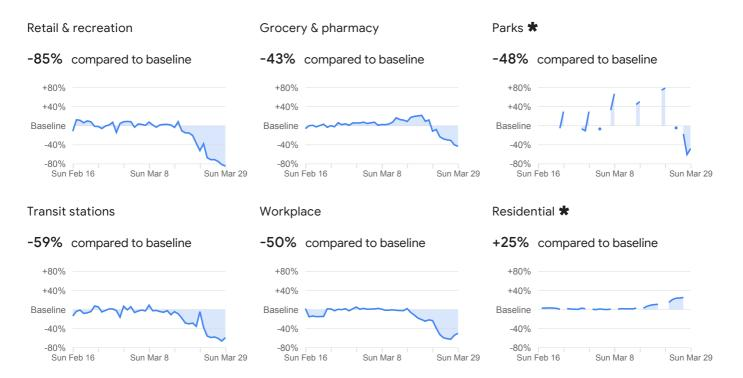


<sup>\*</sup> **Not enough data for this date**: Currently, there is not enough data to provide a complete analysis of this place. Google needs a significant volume of data to generate an aggregated and anonymous view of trends.

### **Bracknell Forest**

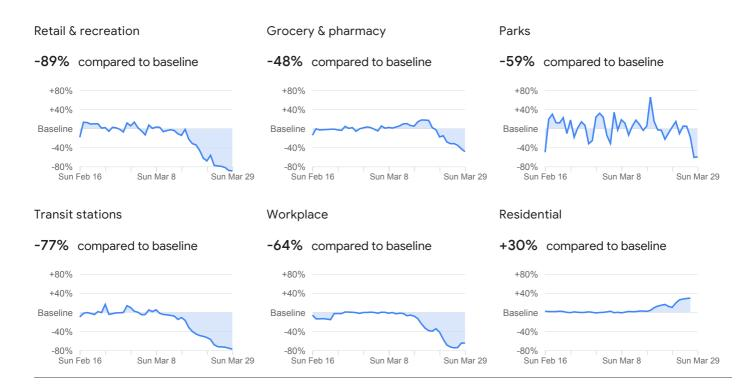


# **Bridgend County Borough**

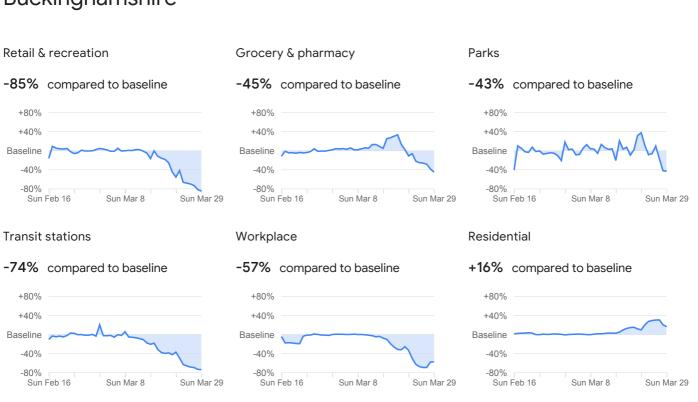


<sup>\*</sup> **Not enough data for this date**: Currently, there is not enough data to provide a complete analysis of this place. Google needs a significant volume of data to generate an aggregated and anonymous view of trends.

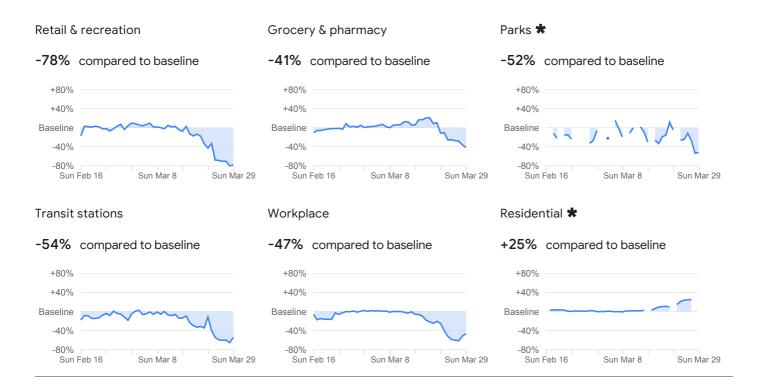
## Brighton and Hove



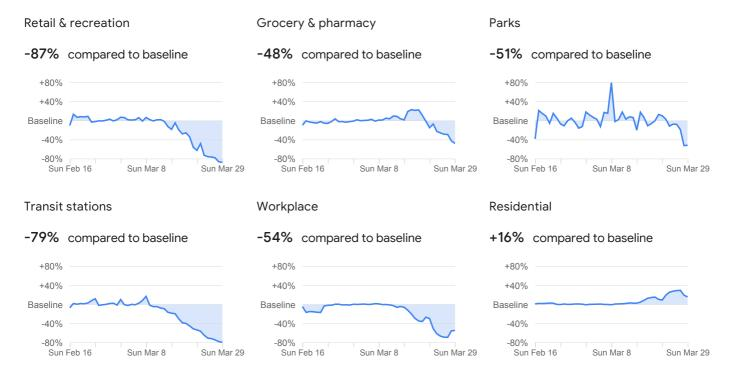
# Buckinghamshire



## Caerphilly County Borough

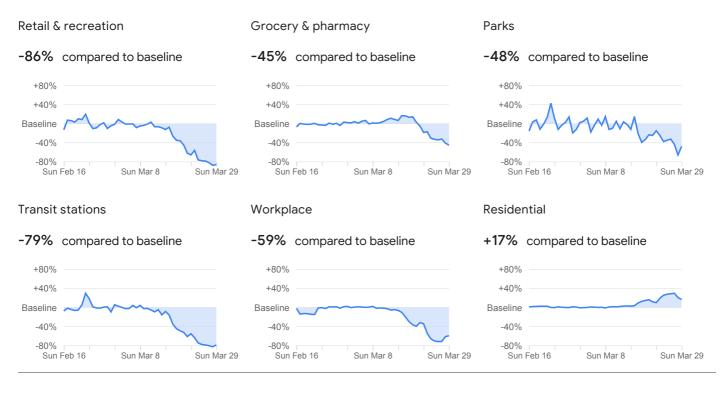


# Cambridgeshire

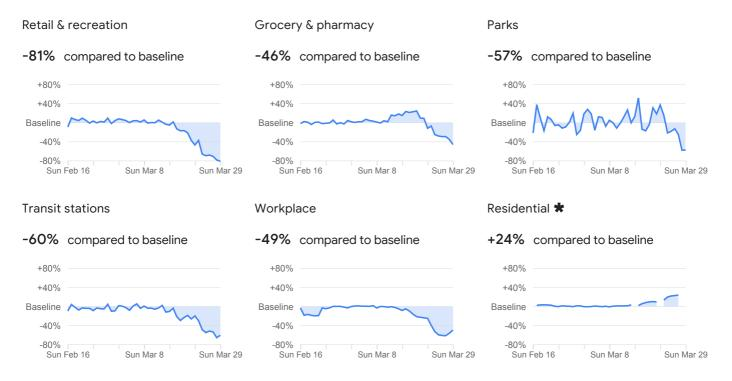


<sup>\*</sup> **Not enough data for this date**: Currently, there is not enough data to provide a complete analysis of this place. Google needs a significant volume of data to generate an aggregated and anonymous view of trends.

#### Cardiff

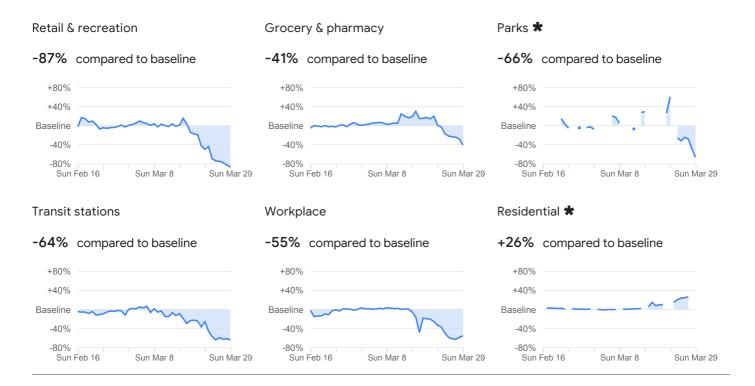


### Carmarthenshire

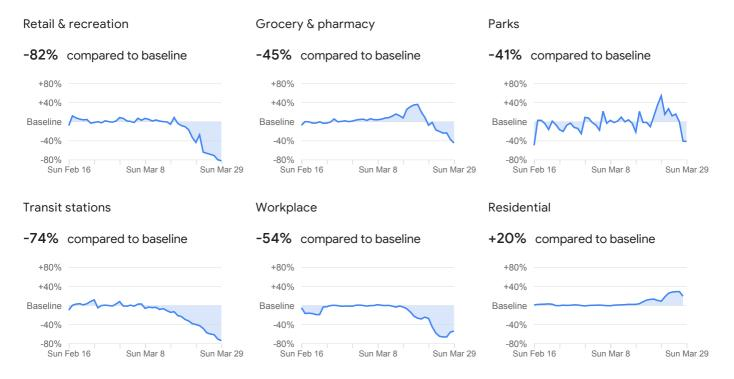


<sup>\*</sup> **Not enough data for this date**: Currently, there is not enough data to provide a complete analysis of this place. Google needs a significant volume of data to generate an aggregated and anonymous view of trends.

### Causeway Coast and Glens



#### Central Bedfordshire

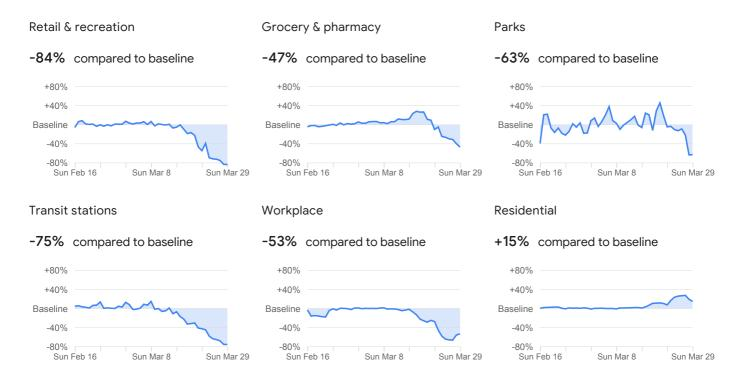


<sup>\*</sup> **Not enough data for this date**: Currently, there is not enough data to provide a complete analysis of this place. Google needs a significant volume of data to generate an aggregated and anonymous view of trends.

### Ceredigion

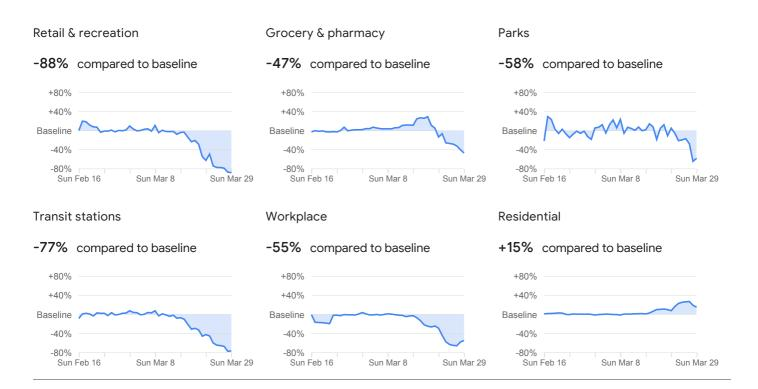


### Cheshire East

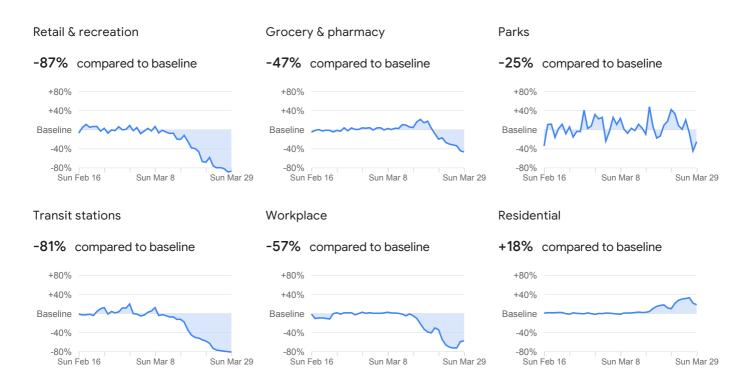


<sup>\*</sup> **Not enough data for this date**: Currently, there is not enough data to provide a complete analysis of this place. Google needs a significant volume of data to generate an aggregated and anonymous view of trends.

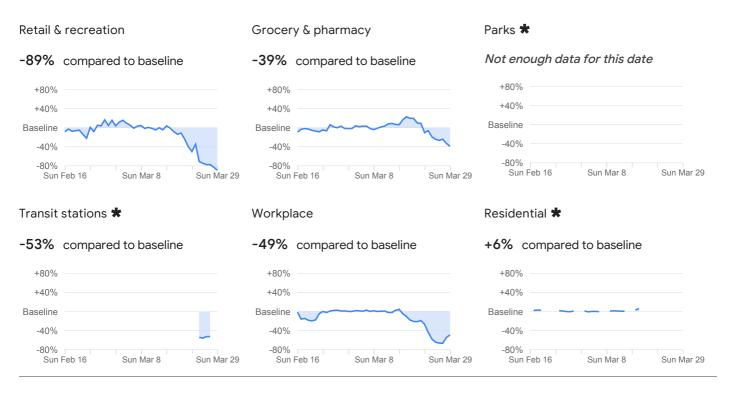
### Cheshire West and Chester



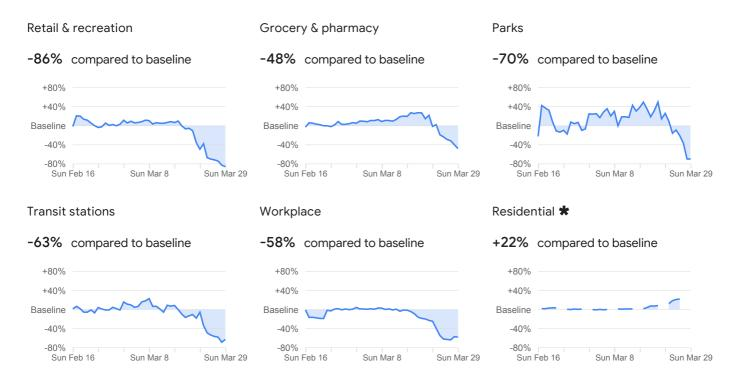
# City of Bristol



#### Clackmannanshire



## Conwy Principal Area



<sup>\*</sup> **Not enough data for this date**: Currently, there is not enough data to provide a complete analysis of this place. Google needs a significant volume of data to generate an aggregated and anonymous view of trends.

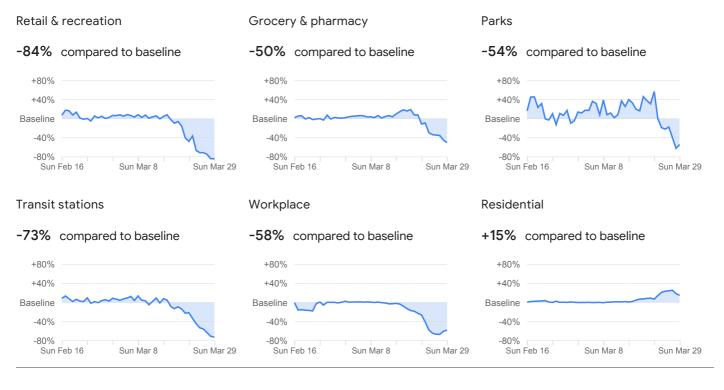
#### Cornwall



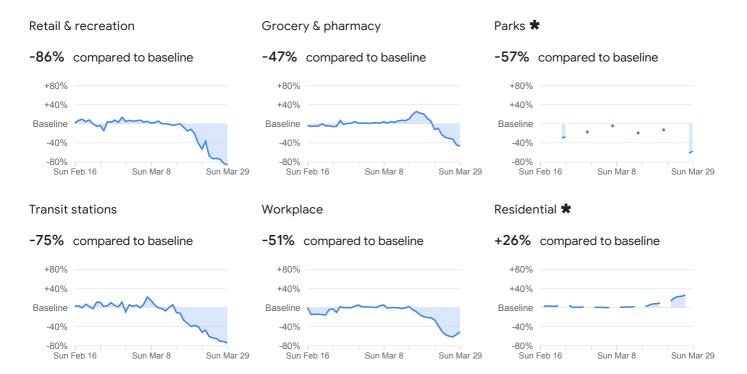
# **County Durham**



#### Cumbria



### Darlington

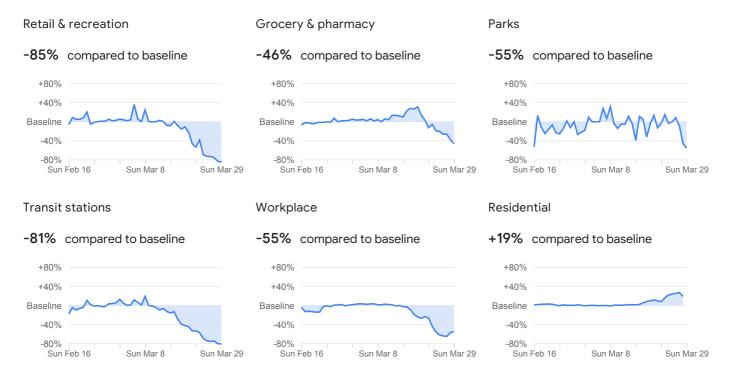


<sup>\*</sup> **Not enough data for this date**: Currently, there is not enough data to provide a complete analysis of this place. Google needs a significant volume of data to generate an aggregated and anonymous view of trends.

### Denbighshire



### Derby

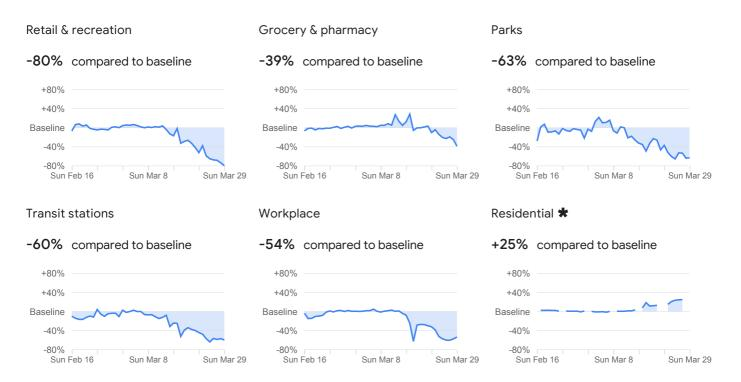


<sup>\*</sup> **Not enough data for this date**: Currently, there is not enough data to provide a complete analysis of this place. Google needs a significant volume of data to generate an aggregated and anonymous view of trends.

### Derbyshire



## **Derry And Strabane**



<sup>\*</sup> **Not enough data for this date**: Currently, there is not enough data to provide a complete analysis of this place. Google needs a significant volume of data to generate an aggregated and anonymous view of trends.

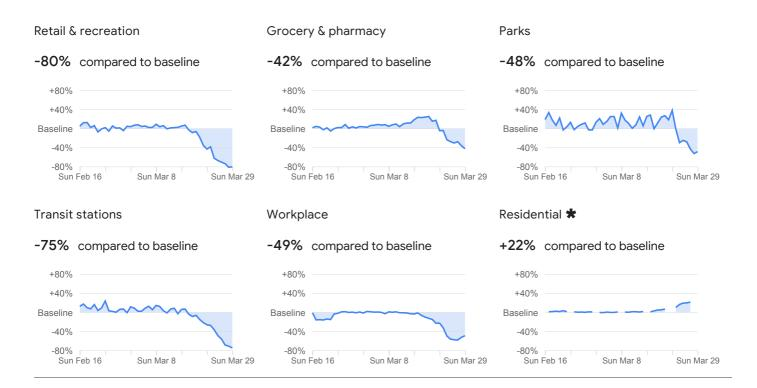
#### Devon



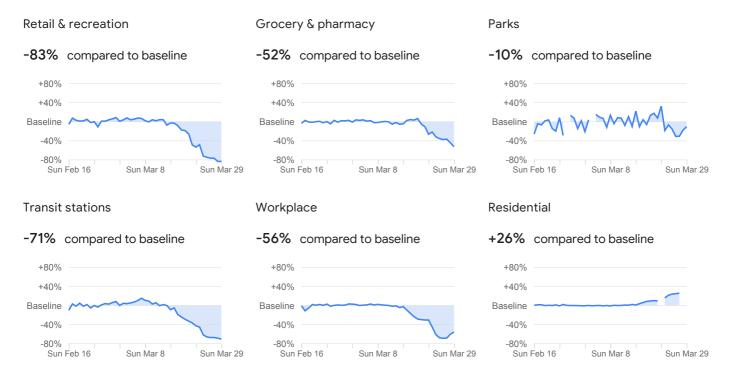
#### Dorset



### **Dumfries and Galloway**

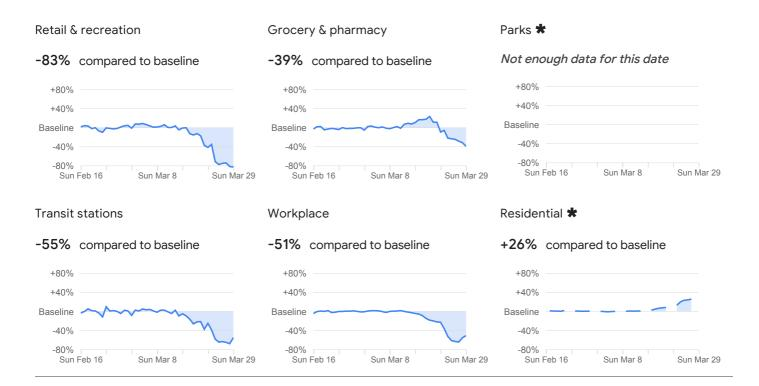


# **Dundee City Council**

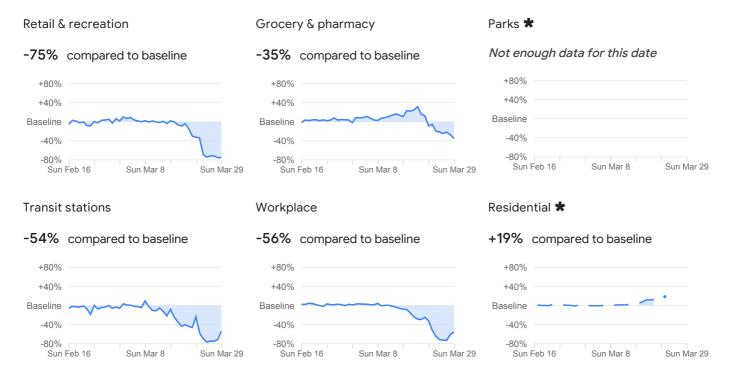


<sup>\*</sup> **Not enough data for this date**: Currently, there is not enough data to provide a complete analysis of this place. Google needs a significant volume of data to generate an aggregated and anonymous view of trends.

### East Ayrshire Council



### East Dunbartonshire Council

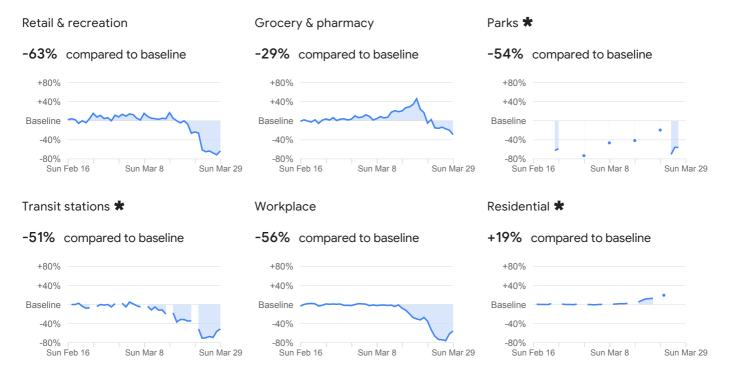


<sup>\*</sup> **Not enough data for this date**: Currently, there is not enough data to provide a complete analysis of this place. Google needs a significant volume of data to generate an aggregated and anonymous view of trends.

#### East Lothian Council

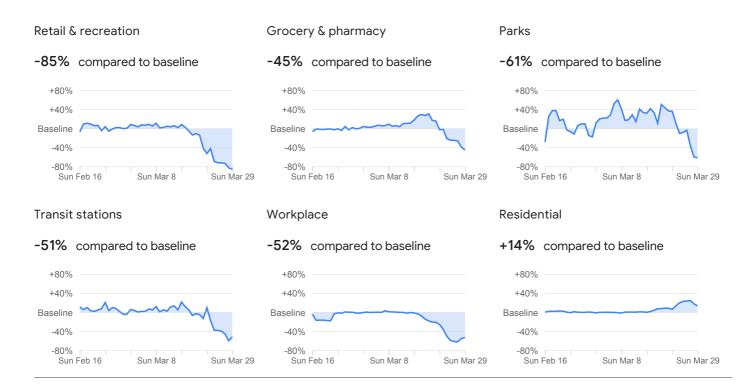


### East Renfrewshire Council



<sup>\*</sup> **Not enough data for this date**: Currently, there is not enough data to provide a complete analysis of this place. Google needs a significant volume of data to generate an aggregated and anonymous view of trends.

## East Riding of Yorkshire



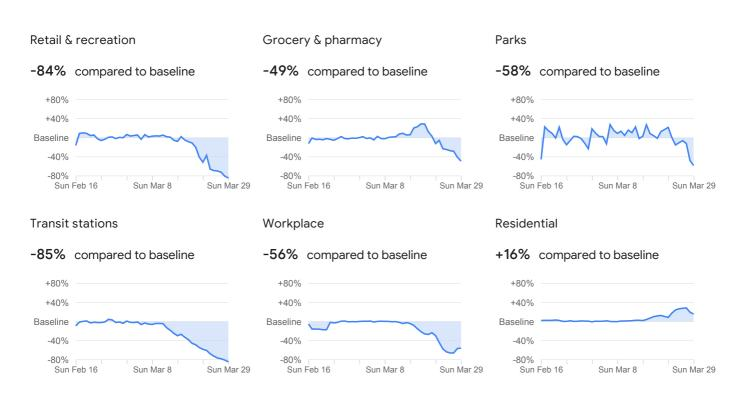
### East Sussex



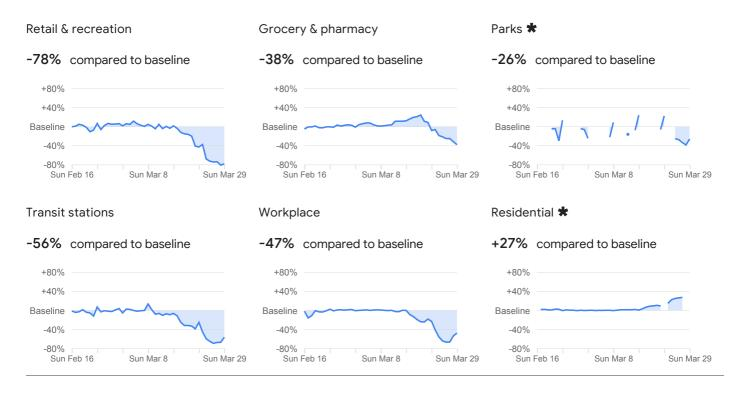
## Edinburgh



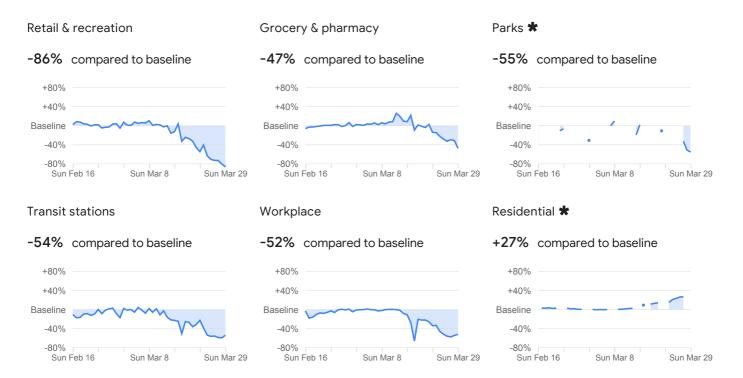
#### Essex



#### **Falkirk**

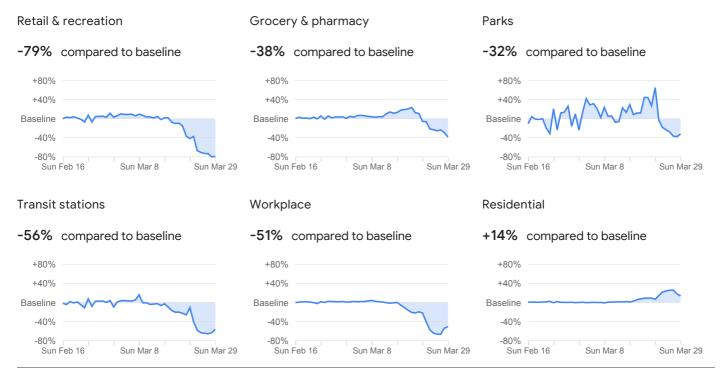


# Fermanagh And Omagh

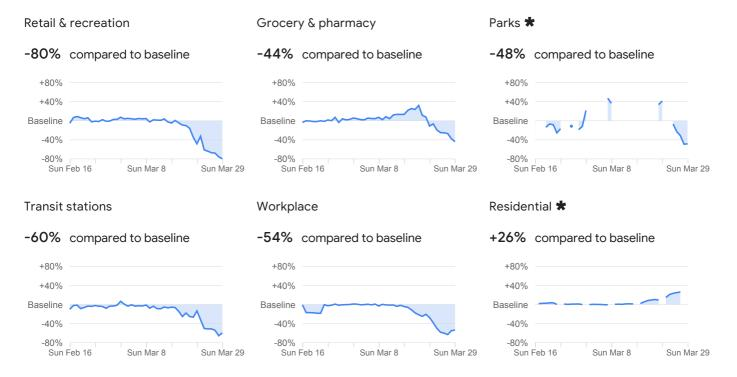


<sup>\*</sup> **Not enough data for this date**: Currently, there is not enough data to provide a complete analysis of this place. Google needs a significant volume of data to generate an aggregated and anonymous view of trends.

#### Fife

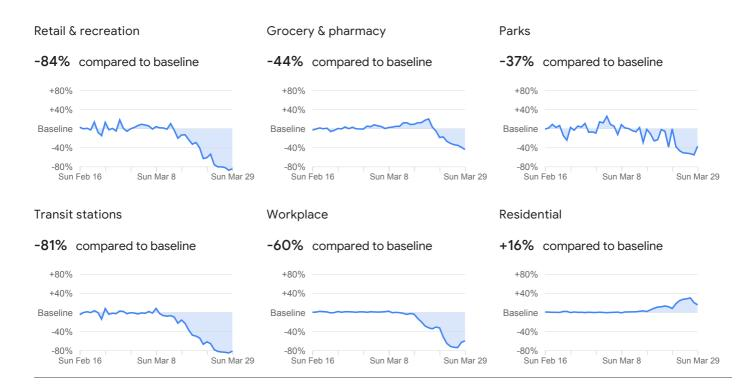


#### **Flintshire**

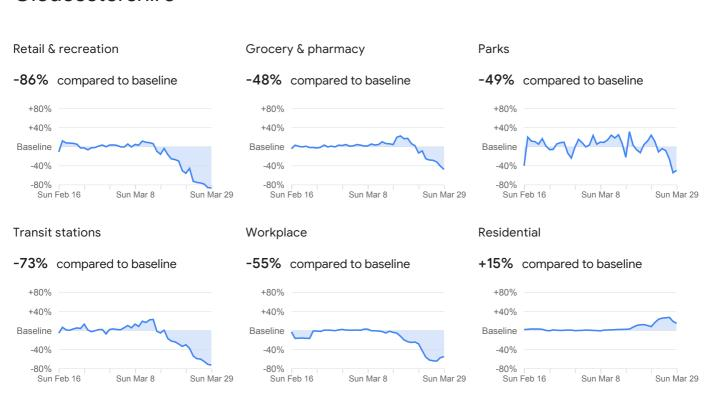


<sup>\*</sup> **Not enough data for this date**: Currently, there is not enough data to provide a complete analysis of this place. Google needs a significant volume of data to generate an aggregated and anonymous view of trends.

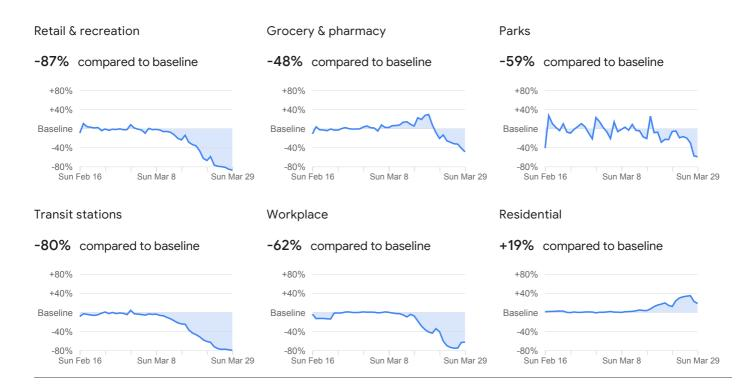
### Glasgow City



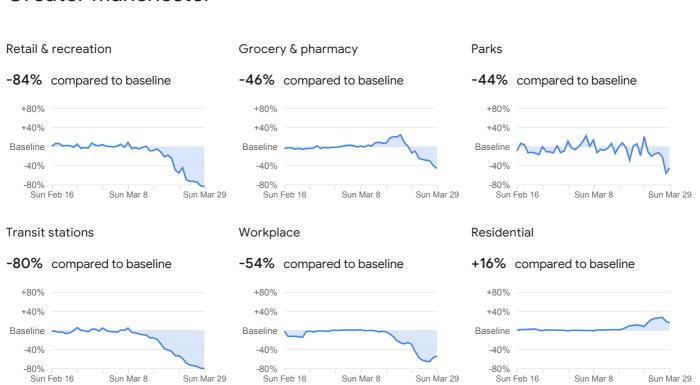
### Gloucestershire



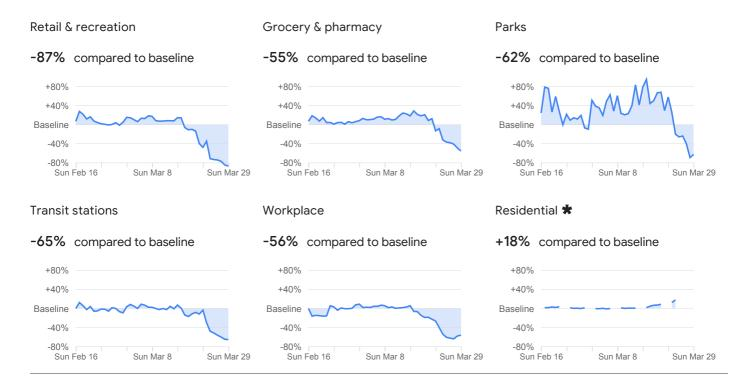
### **Greater London**



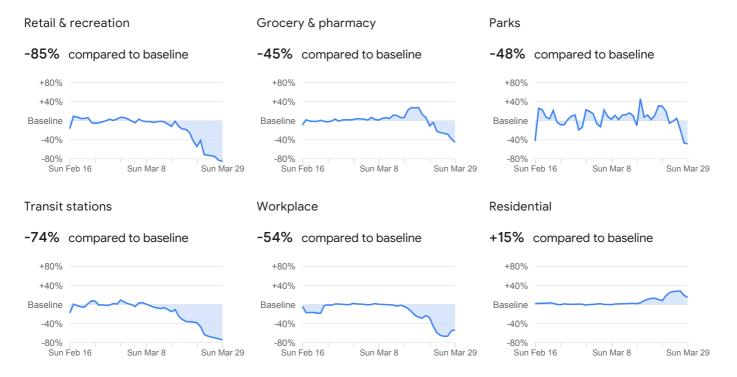
### Greater Manchester



### Gwynedd



### Hampshire

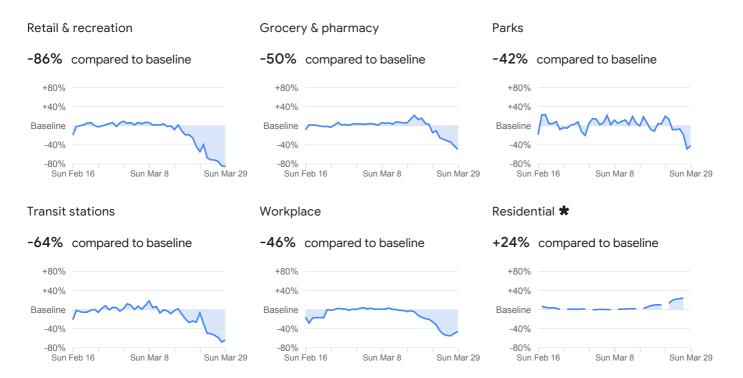


<sup>\*</sup> **Not enough data for this date**: Currently, there is not enough data to provide a complete analysis of this place. Google needs a significant volume of data to generate an aggregated and anonymous view of trends.

### Hartlepool

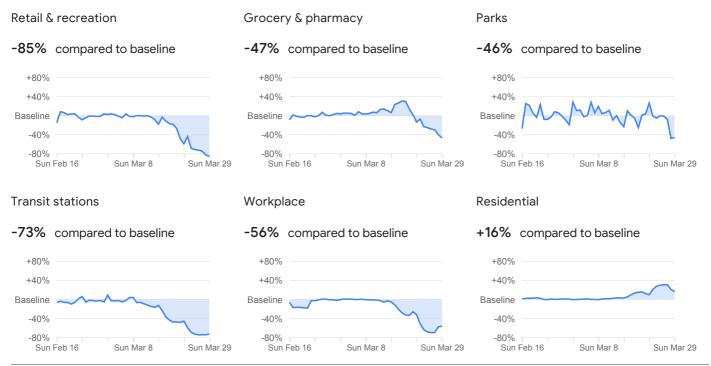


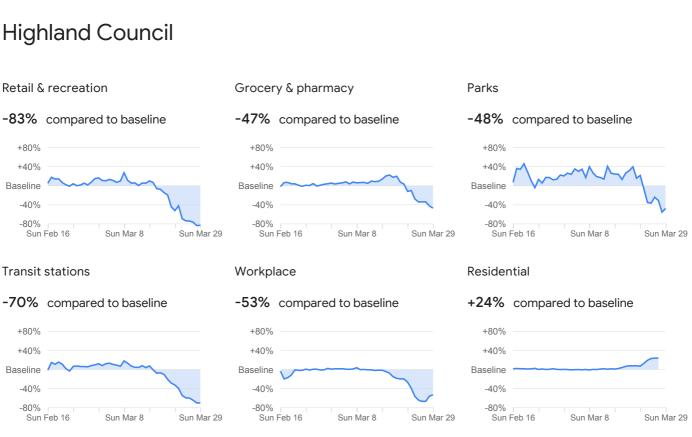
#### Herefordshire



<sup>\*</sup> **Not enough data for this date**: Currently, there is not enough data to provide a complete analysis of this place. Google needs a significant volume of data to generate an aggregated and anonymous view of trends.

### Hertfordshire

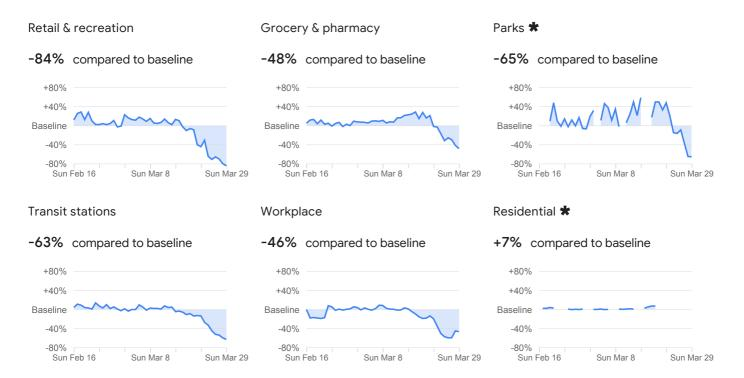




### Inverclyde



# Isle of Anglesey

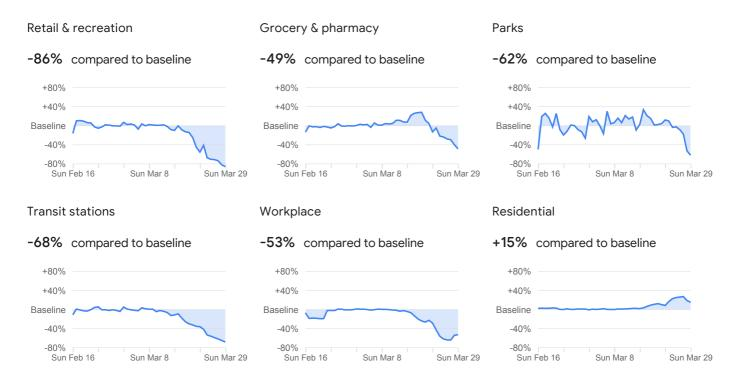


<sup>\*</sup> **Not enough data for this date**: Currently, there is not enough data to provide a complete analysis of this place. Google needs a significant volume of data to generate an aggregated and anonymous view of trends.

### Isle of Wight

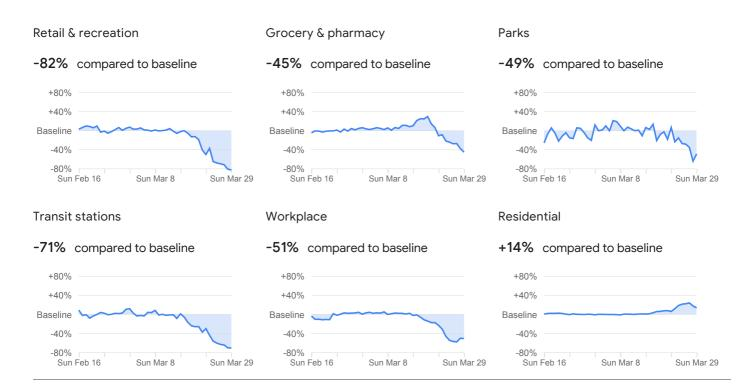


### Kent



<sup>\*</sup> **Not enough data for this date**: Currently, there is not enough data to provide a complete analysis of this place. Google needs a significant volume of data to generate an aggregated and anonymous view of trends.

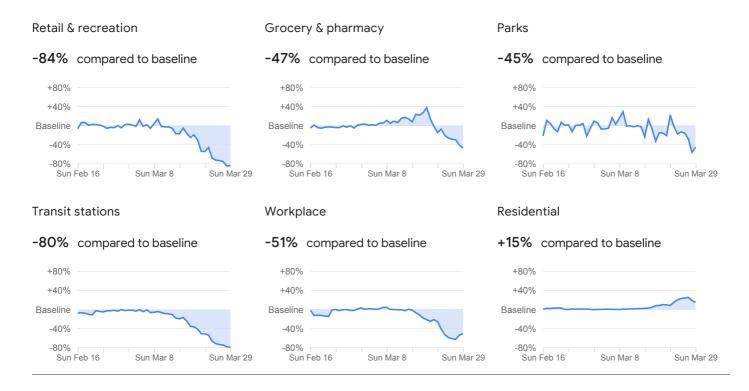
# Kingston upon Hull



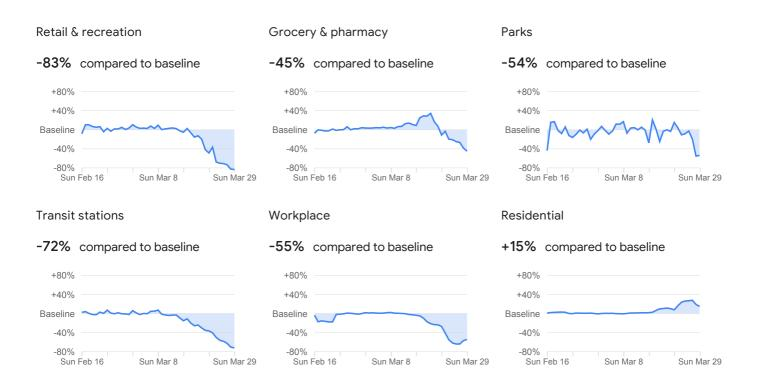
## Lancashire



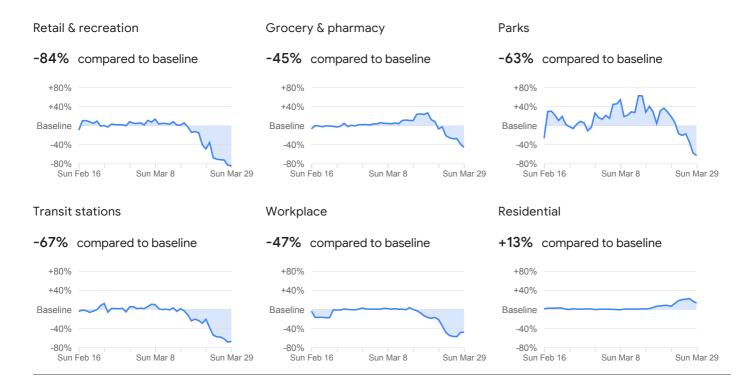
### Leicester



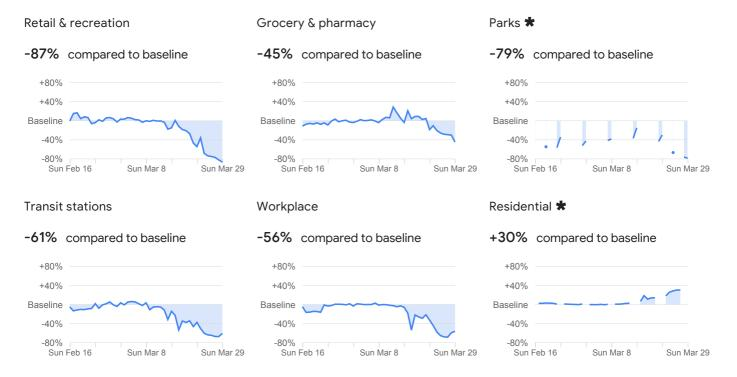
## Leicestershire



### Lincolnshire

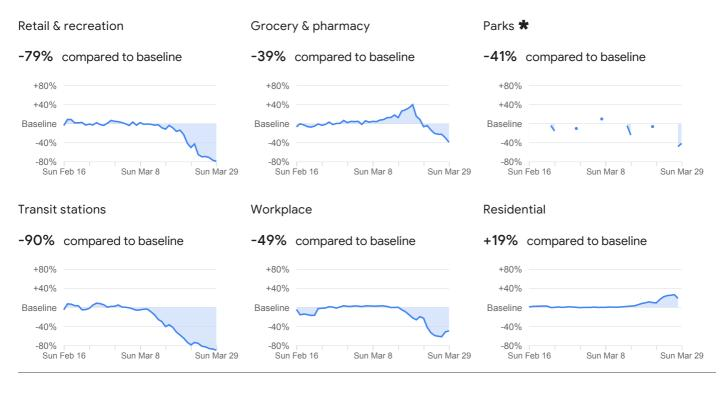


# Lisburn and Castlereagh

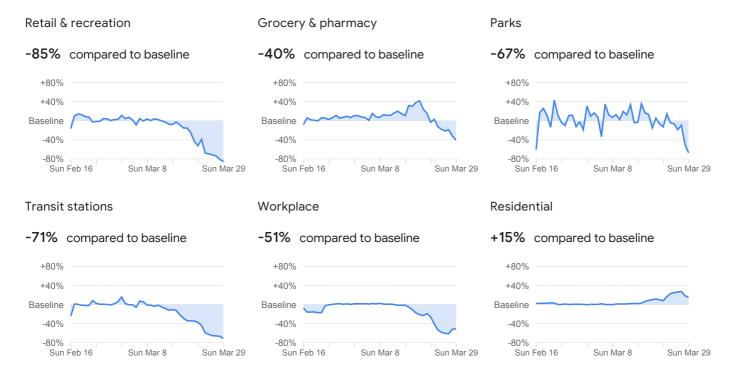


<sup>\*</sup> **Not enough data for this date**: Currently, there is not enough data to provide a complete analysis of this place. Google needs a significant volume of data to generate an aggregated and anonymous view of trends.

#### Luton

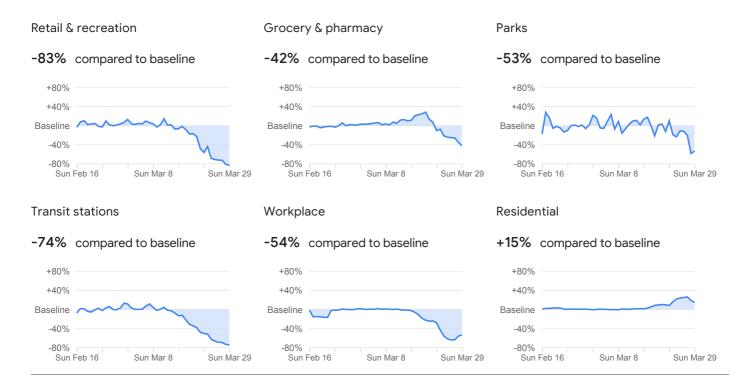


# Medway

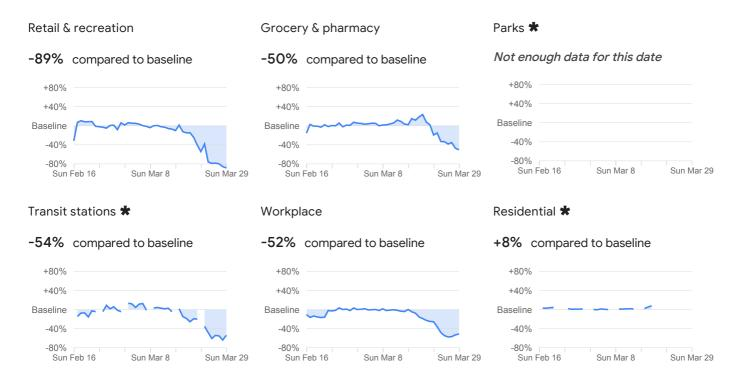


<sup>\*</sup> **Not enough data for this date**: Currently, there is not enough data to provide a complete analysis of this place. Google needs a significant volume of data to generate an aggregated and anonymous view of trends.

## Merseyside

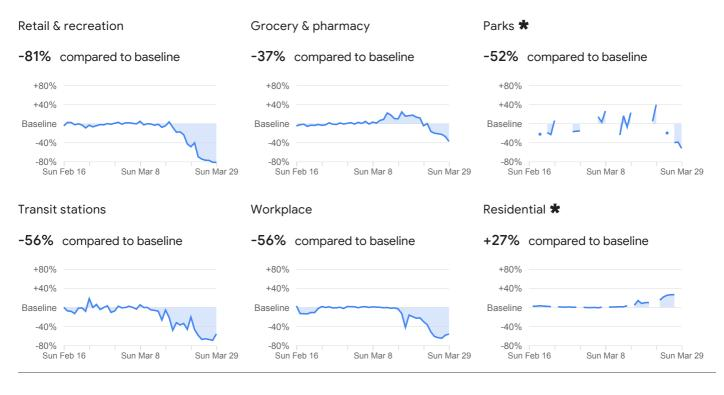


# Merthyr Tydfil County Borough

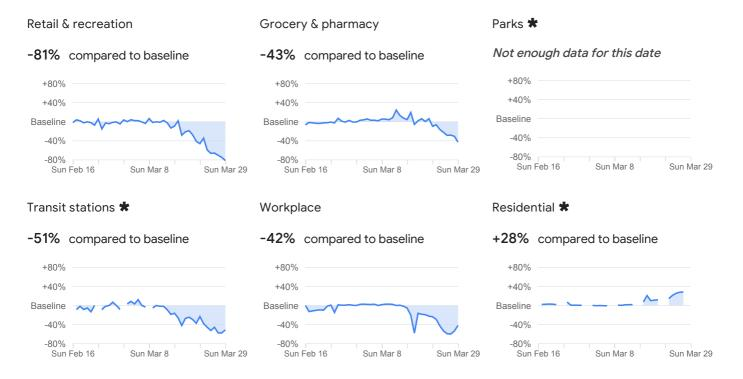


<sup>\*</sup> **Not enough data for this date**: Currently, there is not enough data to provide a complete analysis of this place. Google needs a significant volume of data to generate an aggregated and anonymous view of trends.

## Mid And East Antrim



## Mid Ulster

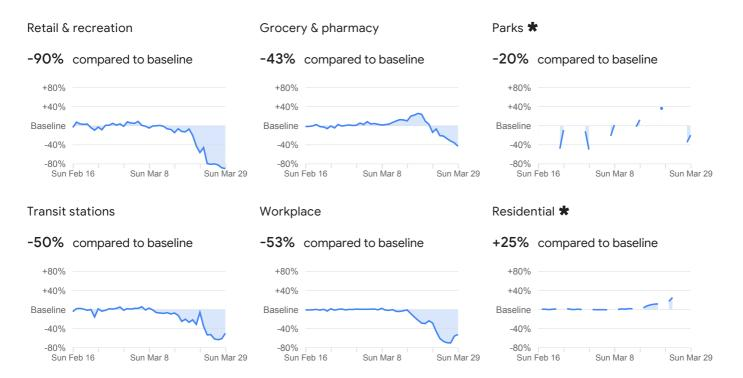


<sup>\*</sup> **Not enough data for this date**: Currently, there is not enough data to provide a complete analysis of this place. Google needs a significant volume of data to generate an aggregated and anonymous view of trends.

## Middlesbrough



## Midlothian

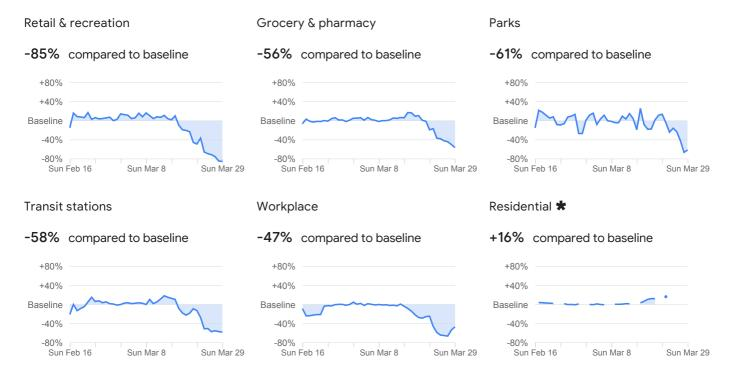


<sup>\*</sup> **Not enough data for this date**: Currently, there is not enough data to provide a complete analysis of this place. Google needs a significant volume of data to generate an aggregated and anonymous view of trends.

## Milton Keynes



## Monmouthshire

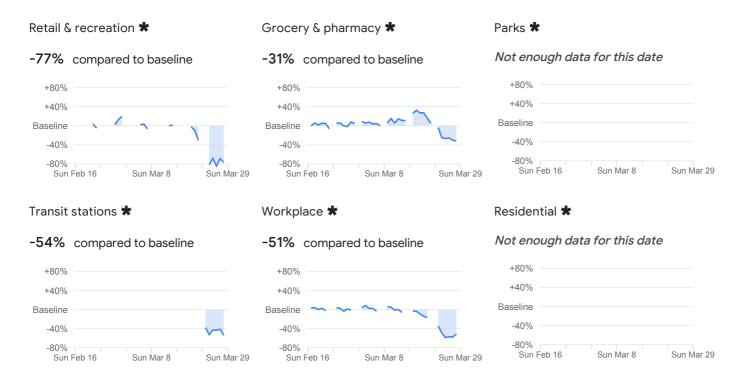


<sup>\*</sup> **Not enough data for this date**: Currently, there is not enough data to provide a complete analysis of this place. Google needs a significant volume of data to generate an aggregated and anonymous view of trends.

## Moray

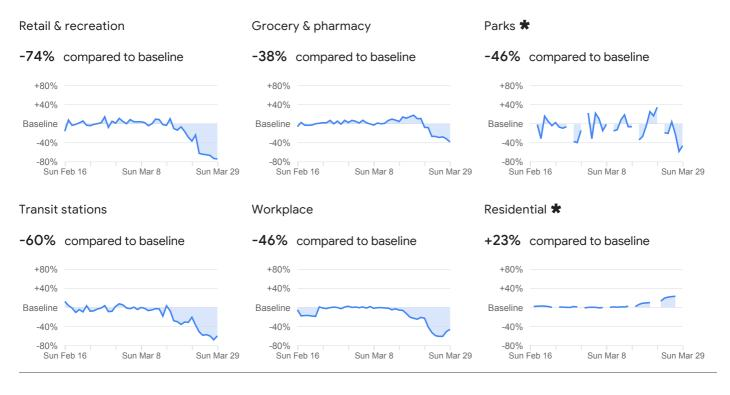


### Na h-Eileanan an Iar

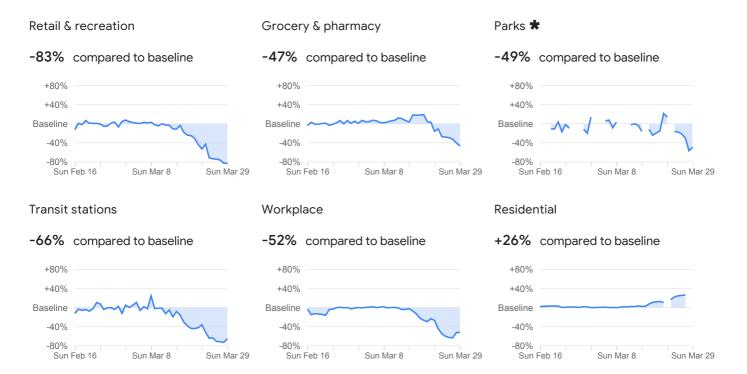


<sup>\*</sup> **Not enough data for this date**: Currently, there is not enough data to provide a complete analysis of this place. Google needs a significant volume of data to generate an aggregated and anonymous view of trends.

# Neath Port Talbot Principle Area



# Newport

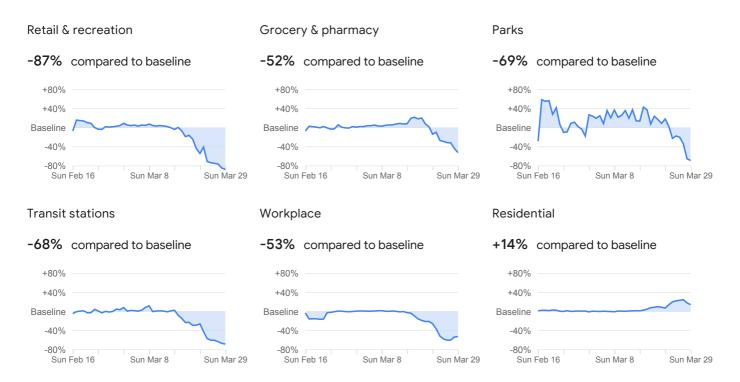


<sup>\*</sup> **Not enough data for this date**: Currently, there is not enough data to provide a complete analysis of this place. Google needs a significant volume of data to generate an aggregated and anonymous view of trends.

# Newry and Mourne And Down

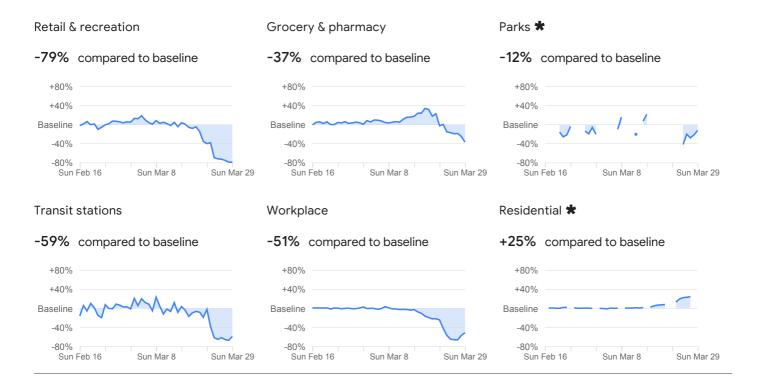


### Norfolk

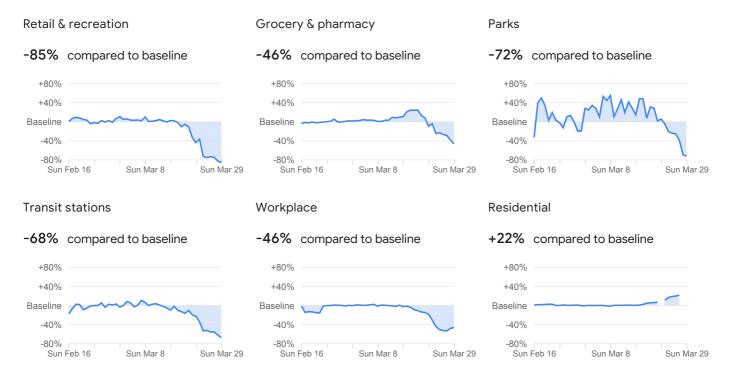


<sup>\*</sup> **Not enough data for this date**: Currently, there is not enough data to provide a complete analysis of this place. Google needs a significant volume of data to generate an aggregated and anonymous view of trends.

# North Ayrshire Council

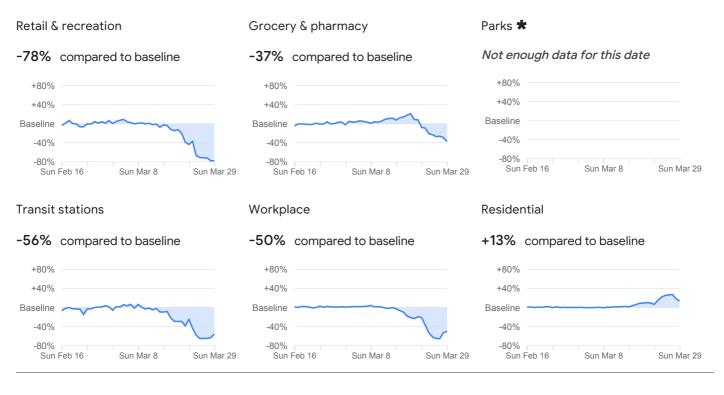


## North East Lincolnshire

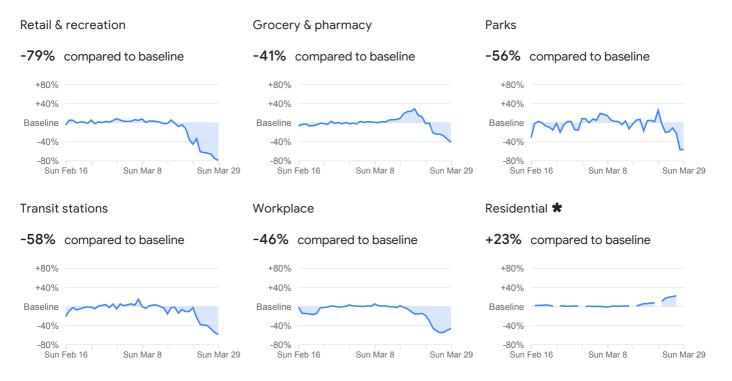


<sup>\*</sup> **Not enough data for this date**: Currently, there is not enough data to provide a complete analysis of this place. Google needs a significant volume of data to generate an aggregated and anonymous view of trends.

#### North Lanarkshire

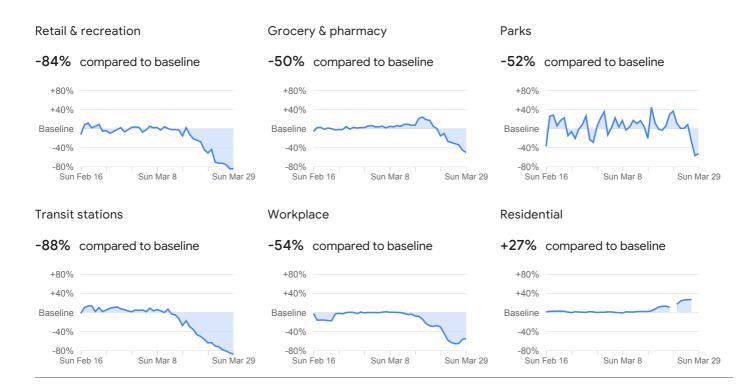


### North Lincolnshire

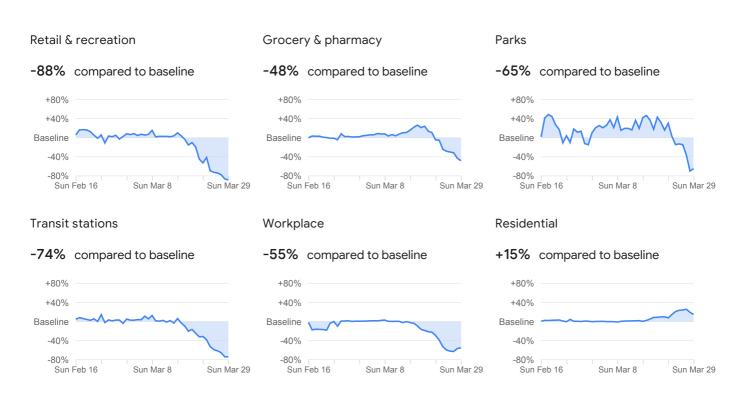


<sup>\*</sup> **Not enough data for this date**: Currently, there is not enough data to provide a complete analysis of this place. Google needs a significant volume of data to generate an aggregated and anonymous view of trends.

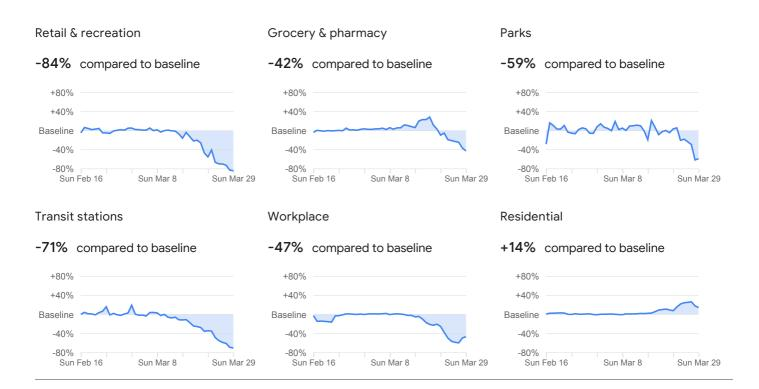
### North Somerset



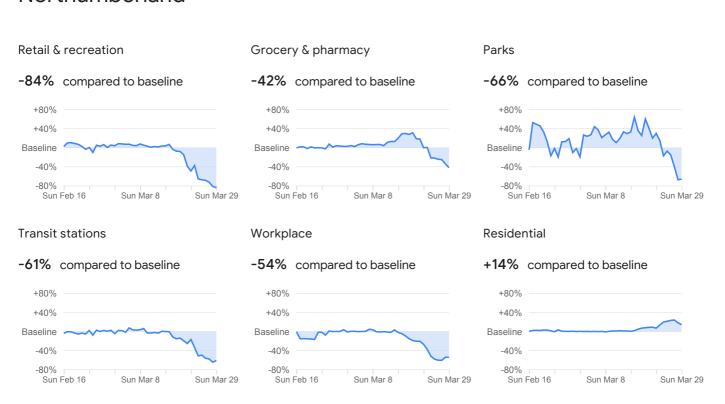
# North Yorkshire



# Northamptonshire



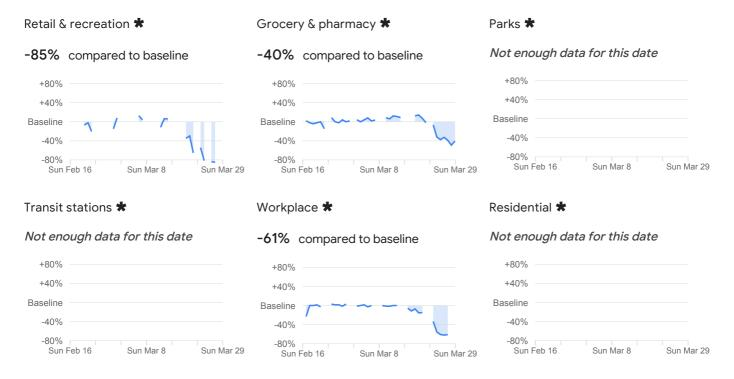
## Northumberland



## Nottinghamshire

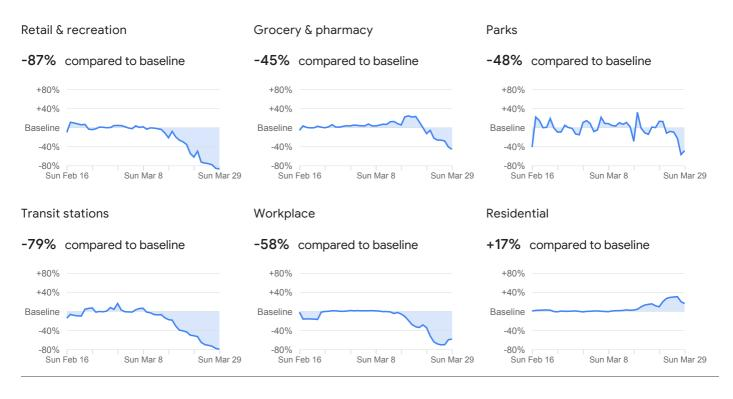


# Orkney

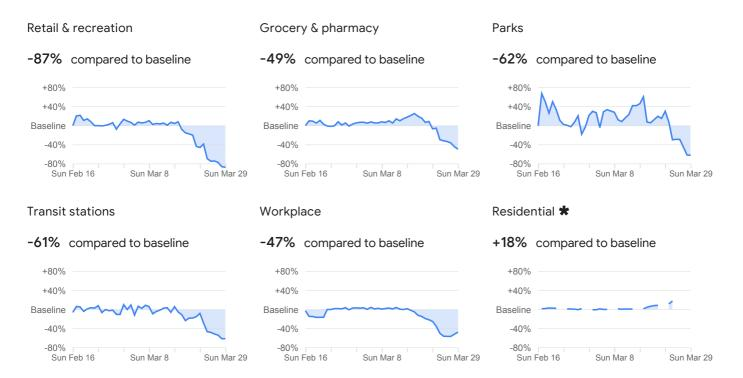


<sup>\*</sup> **Not enough data for this date**: Currently, there is not enough data to provide a complete analysis of this place. Google needs a significant volume of data to generate an aggregated and anonymous view of trends.

#### Oxfordshire



## Pembrokeshire

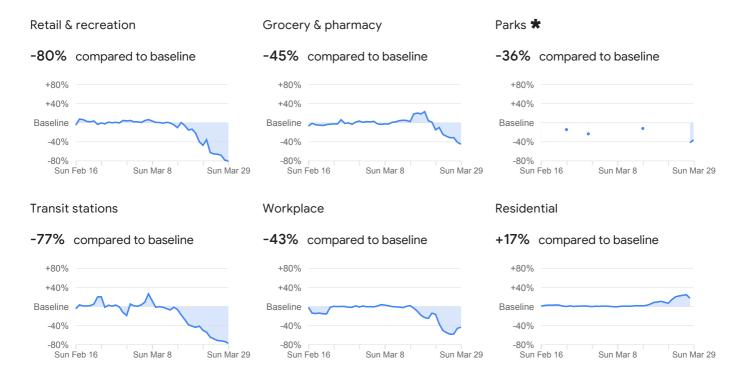


<sup>\*</sup> **Not enough data for this date**: Currently, there is not enough data to provide a complete analysis of this place. Google needs a significant volume of data to generate an aggregated and anonymous view of trends.

## Perth and Kinross

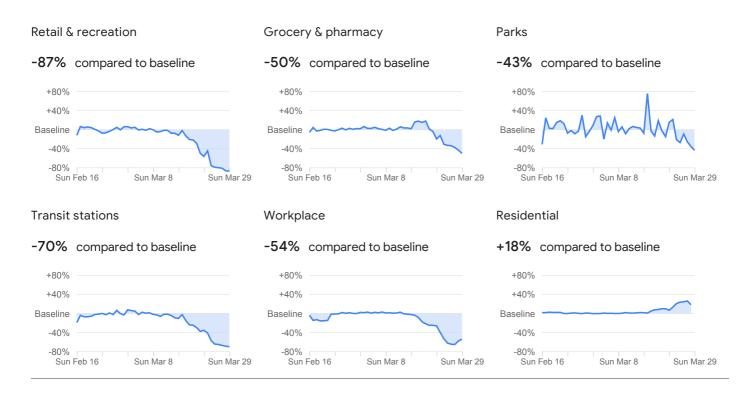


# Peterborough

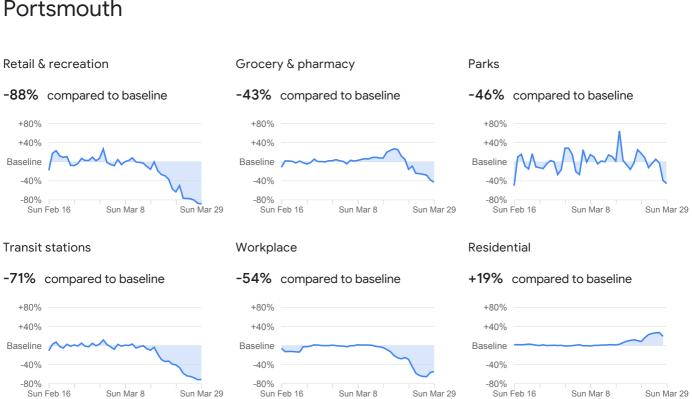


<sup>\*</sup> **Not enough data for this date**: Currently, there is not enough data to provide a complete analysis of this place. Google needs a significant volume of data to generate an aggregated and anonymous view of trends.

# **Plymouth**



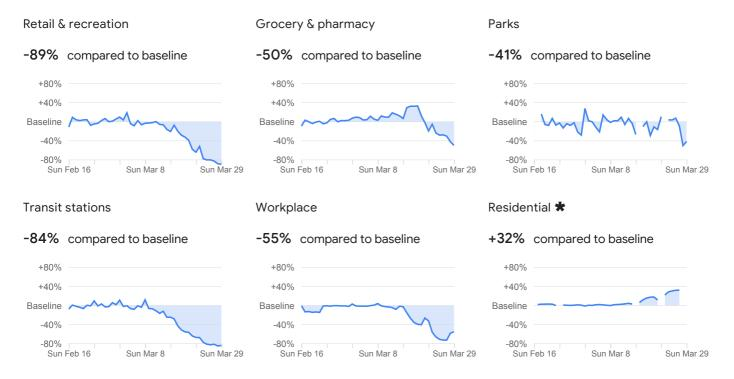
## Portsmouth



## Powys

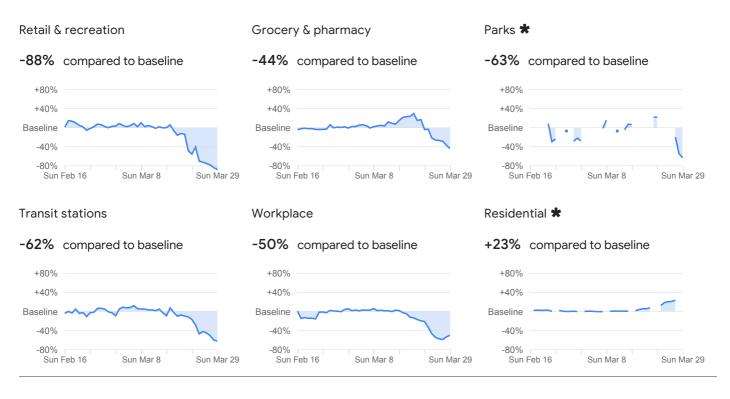


# Reading

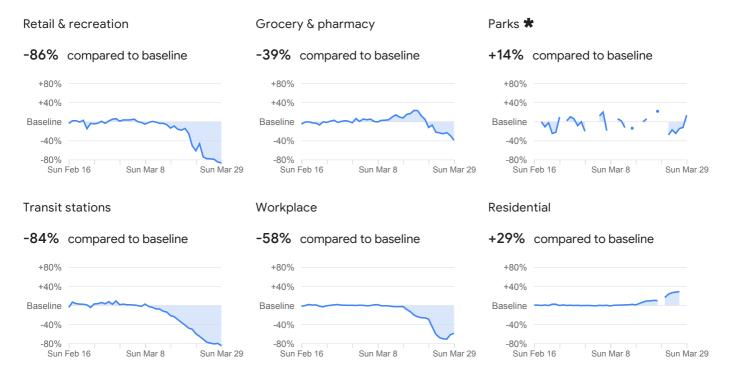


<sup>\*</sup> **Not enough data for this date**: Currently, there is not enough data to provide a complete analysis of this place. Google needs a significant volume of data to generate an aggregated and anonymous view of trends.

## Redcar and Cleveland



### Renfrewshire

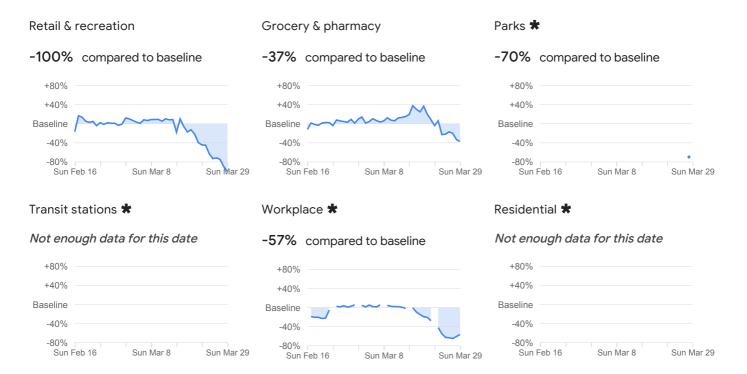


<sup>\*</sup> **Not enough data for this date**: Currently, there is not enough data to provide a complete analysis of this place. Google needs a significant volume of data to generate an aggregated and anonymous view of trends.

# Rhondda Cynon Taff



## Rutland

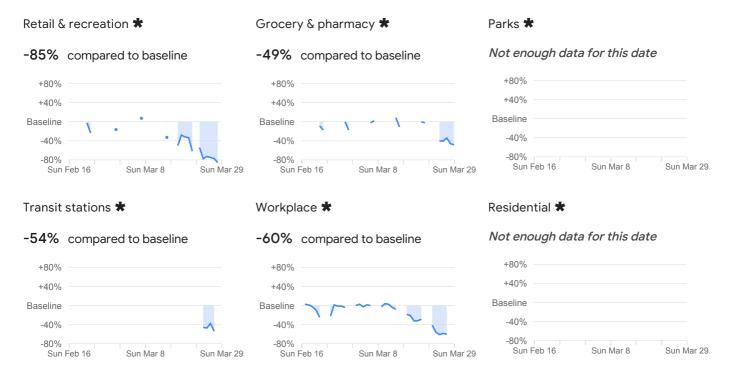


<sup>\*</sup> **Not enough data for this date**: Currently, there is not enough data to provide a complete analysis of this place. Google needs a significant volume of data to generate an aggregated and anonymous view of trends.

## **Scottish Borders**



### Shetland Islands

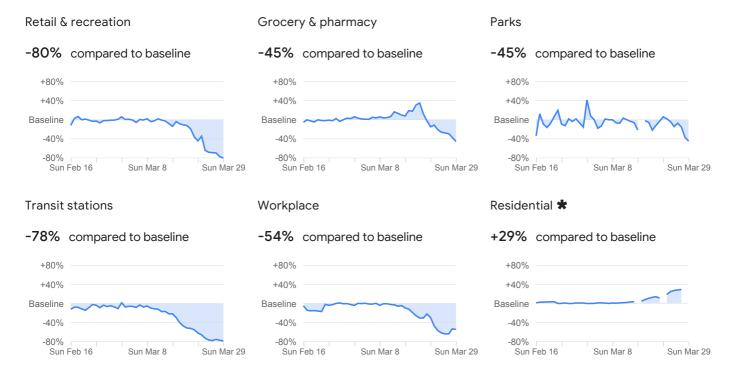


<sup>\*</sup> **Not enough data for this date**: Currently, there is not enough data to provide a complete analysis of this place. Google needs a significant volume of data to generate an aggregated and anonymous view of trends.

## Shropshire



# Slough

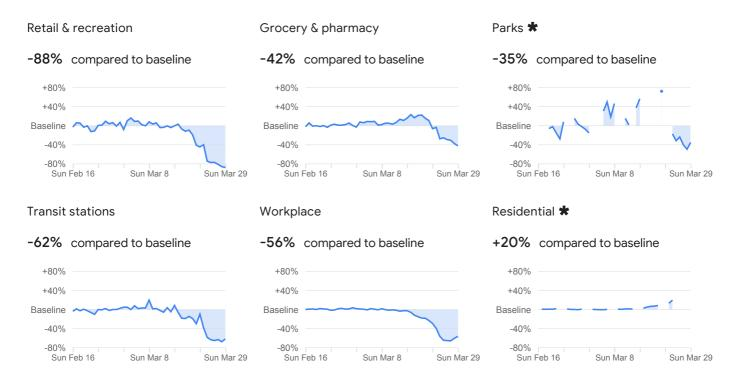


<sup>\*</sup> **Not enough data for this date**: Currently, there is not enough data to provide a complete analysis of this place. Google needs a significant volume of data to generate an aggregated and anonymous view of trends.

#### Somerset

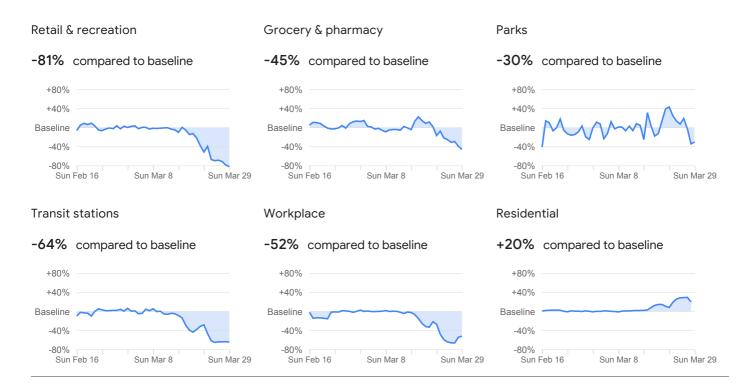


# South Ayrshire Council

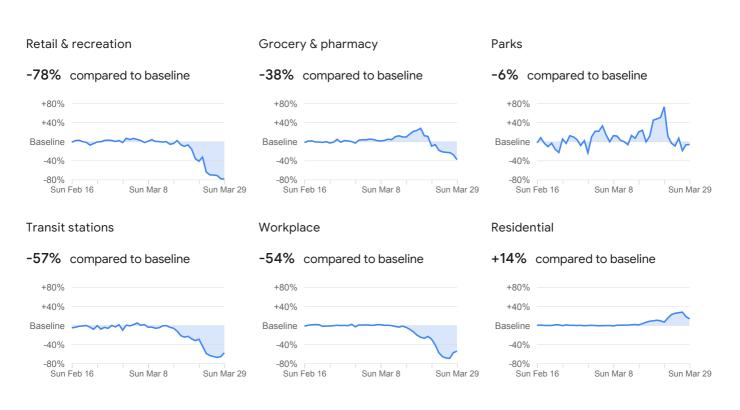


<sup>\*</sup> **Not enough data for this date**: Currently, there is not enough data to provide a complete analysis of this place. Google needs a significant volume of data to generate an aggregated and anonymous view of trends.

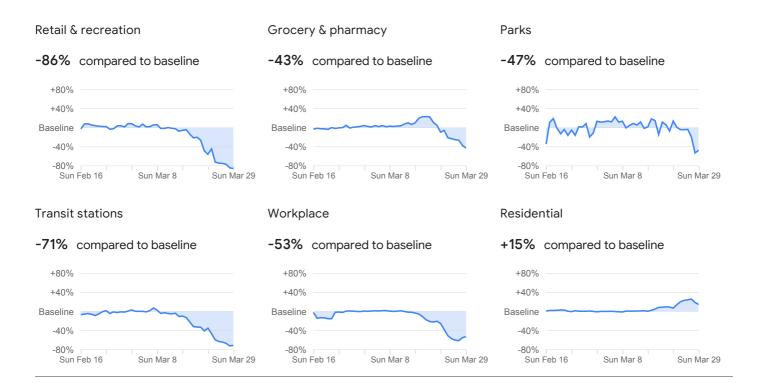
## South Gloucestershire



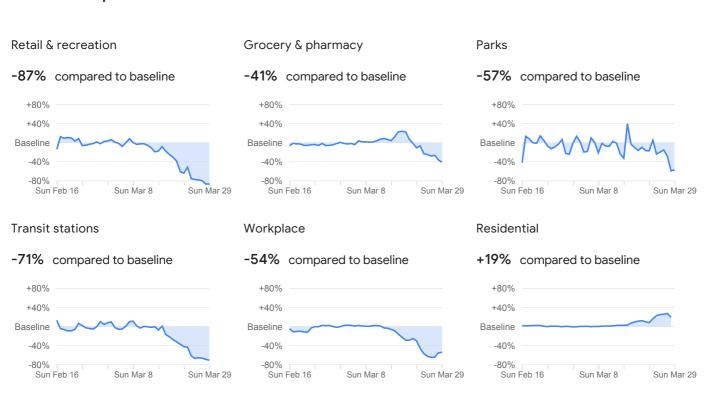
## South Lanarkshire



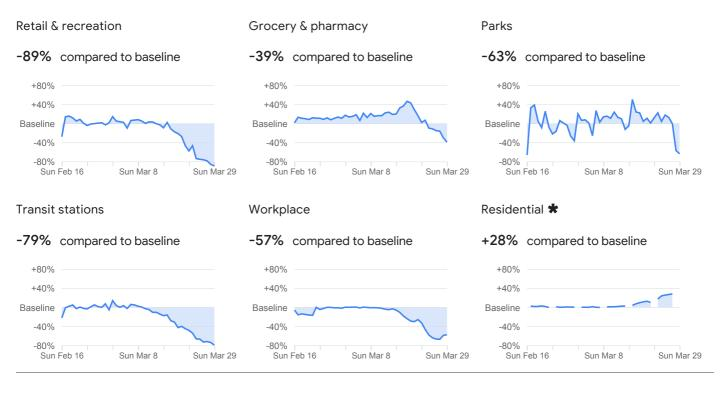
## South Yorkshire



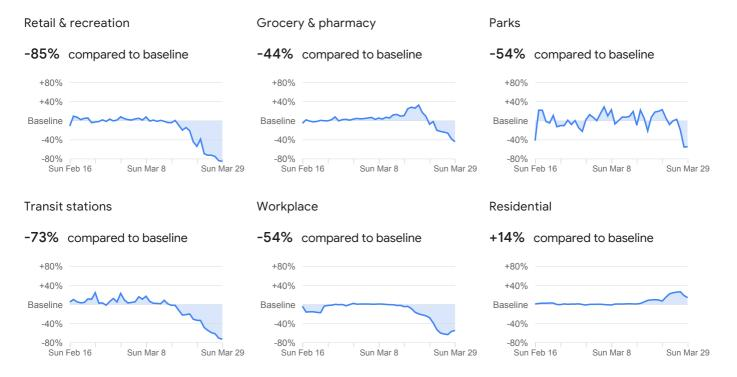
# Southampton



### Southend-on-Sea

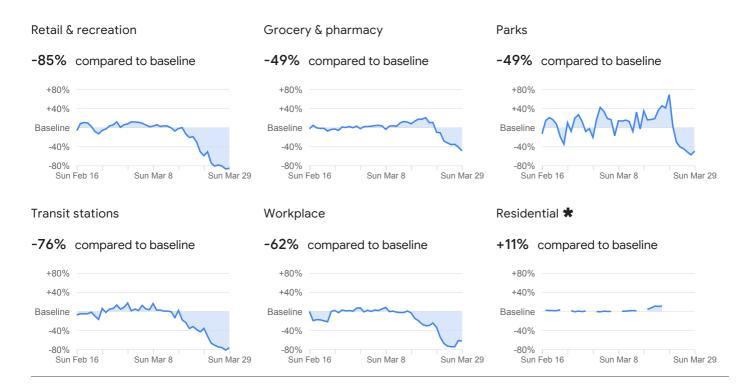


### Staffordshire

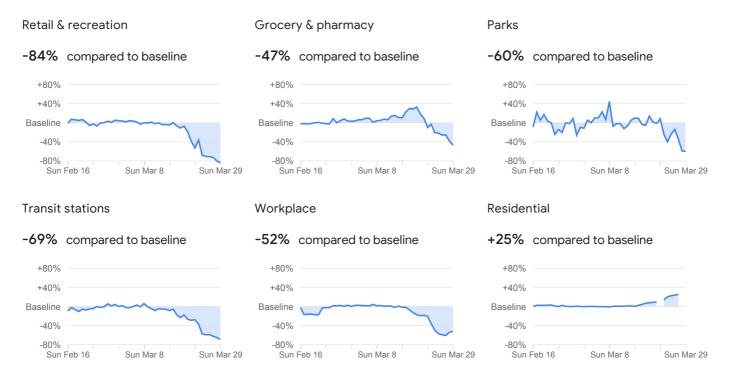


<sup>\*</sup> **Not enough data for this date**: Currently, there is not enough data to provide a complete analysis of this place. Google needs a significant volume of data to generate an aggregated and anonymous view of trends.

# Stirling



## Stockton-on-Tees

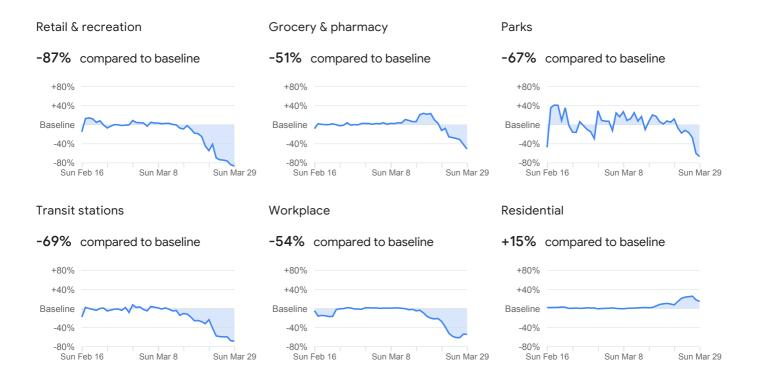


<sup>\*</sup> **Not enough data for this date**: Currently, there is not enough data to provide a complete analysis of this place. Google needs a significant volume of data to generate an aggregated and anonymous view of trends.

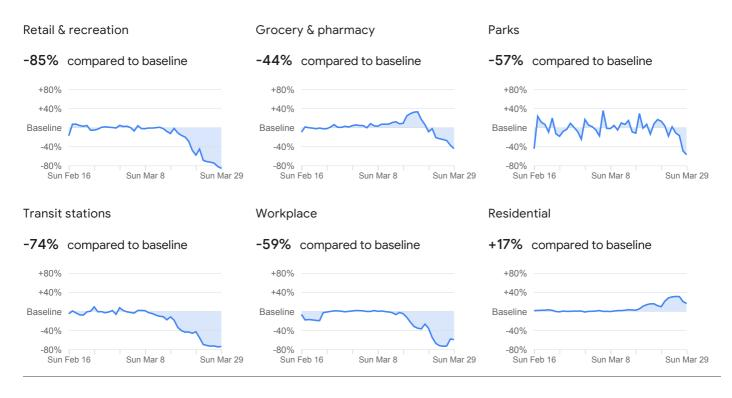
## Stoke-on-Trent



## Suffolk



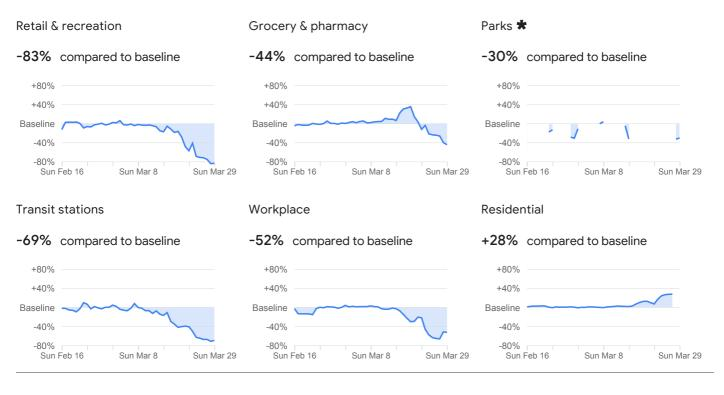
# Surrey



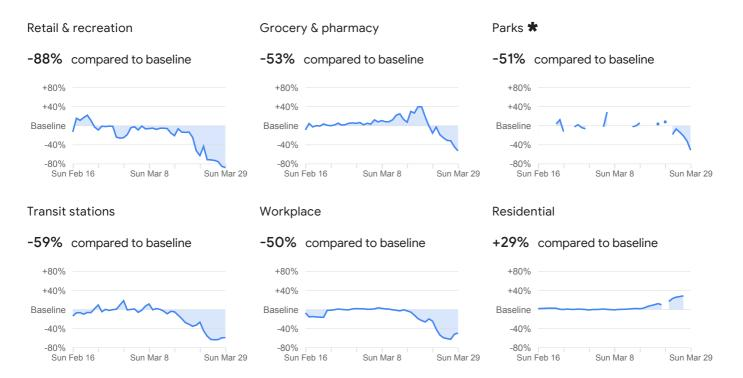
### Swansea



### **Swindon**



### **Thurrock**

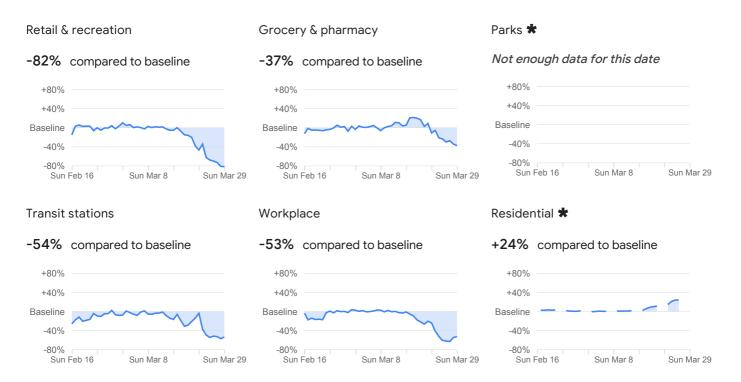


<sup>\*</sup> **Not enough data for this date**: Currently, there is not enough data to provide a complete analysis of this place. Google needs a significant volume of data to generate an aggregated and anonymous view of trends.

## Torbay

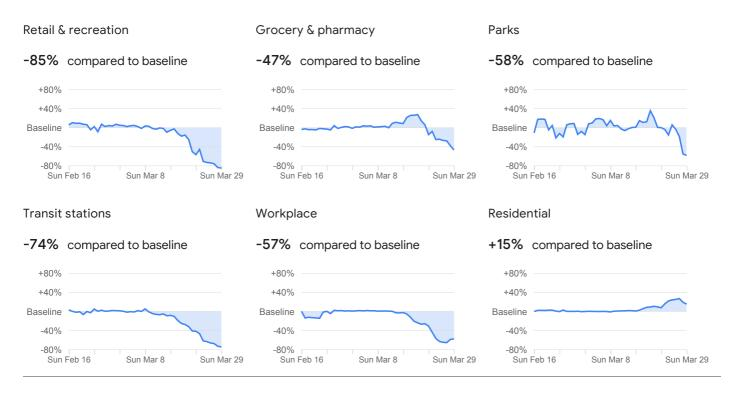


# Torfaen Principal Area

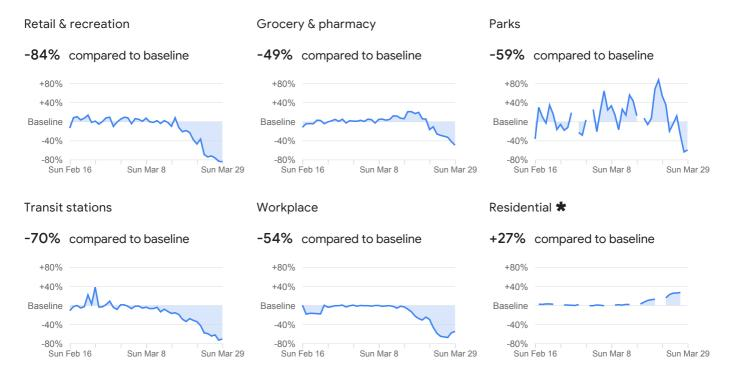


<sup>\*</sup> **Not enough data for this date**: Currently, there is not enough data to provide a complete analysis of this place. Google needs a significant volume of data to generate an aggregated and anonymous view of trends.

## Tyne and Wear

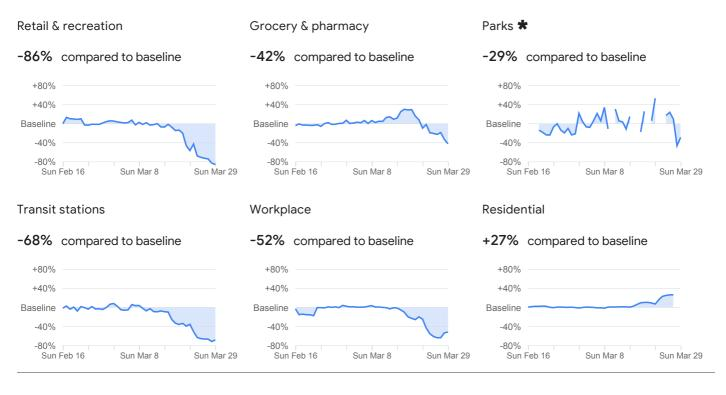


# Vale of Glamorgan

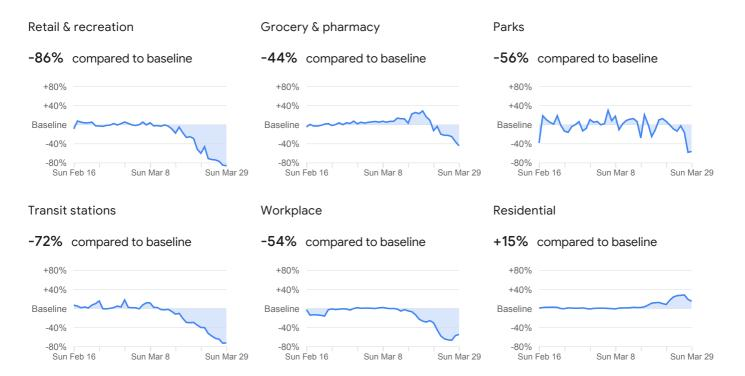


<sup>\*</sup> **Not enough data for this date**: Currently, there is not enough data to provide a complete analysis of this place. Google needs a significant volume of data to generate an aggregated and anonymous view of trends.

# Warrington

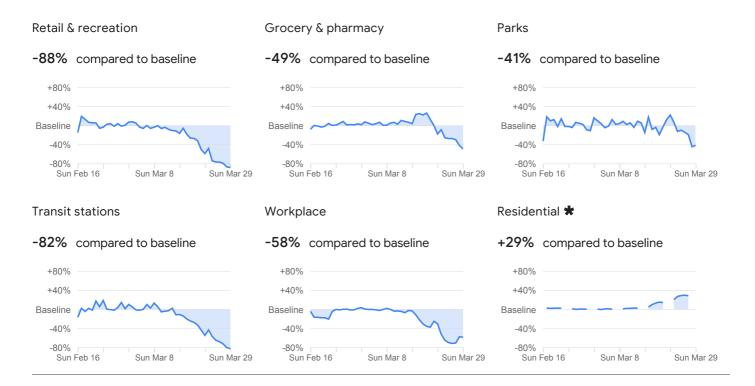


### Warwickshire

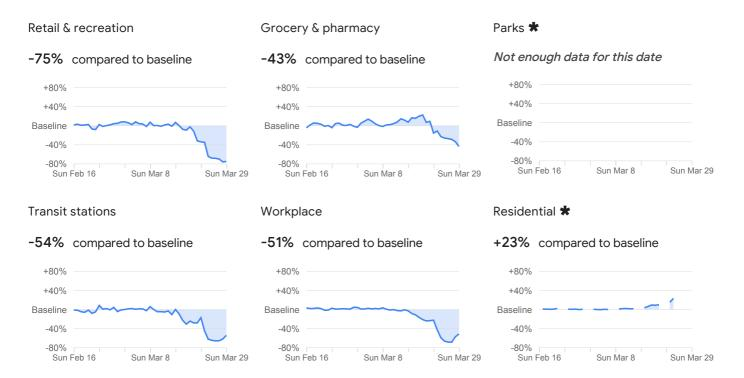


<sup>\*</sup> **Not enough data for this date**: Currently, there is not enough data to provide a complete analysis of this place. Google needs a significant volume of data to generate an aggregated and anonymous view of trends.

#### West Berkshire

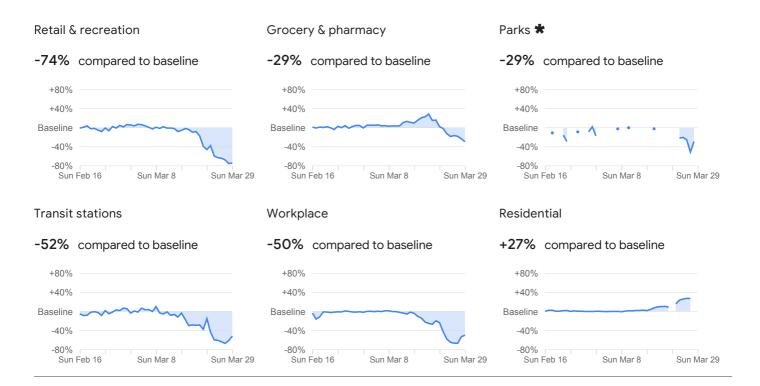


## West Dunbartonshire Council

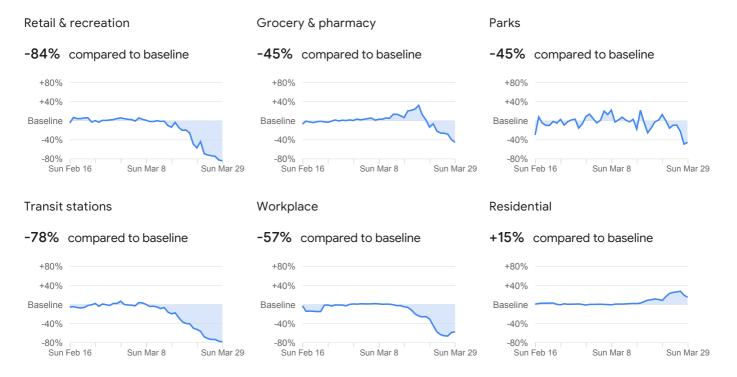


<sup>\*</sup> **Not enough data for this date**: Currently, there is not enough data to provide a complete analysis of this place. Google needs a significant volume of data to generate an aggregated and anonymous view of trends.

#### West Lothian

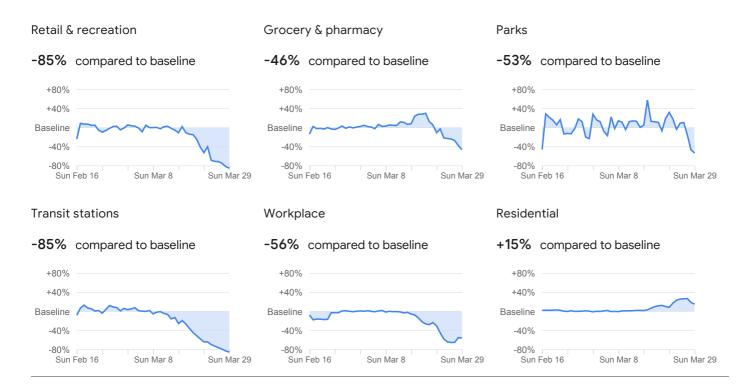


## West Midlands

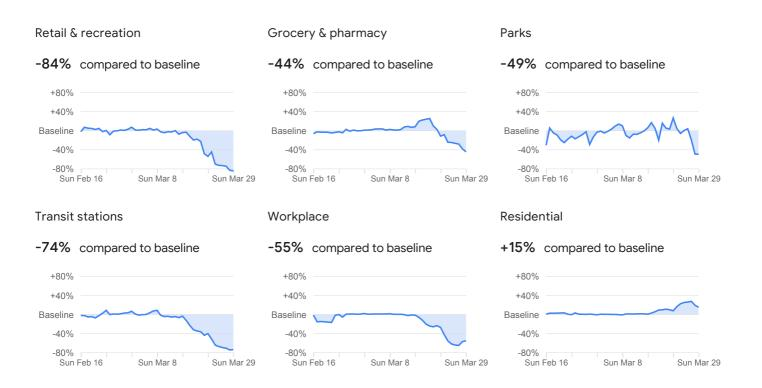


<sup>\*</sup> **Not enough data for this date**: Currently, there is not enough data to provide a complete analysis of this place. Google needs a significant volume of data to generate an aggregated and anonymous view of trends.

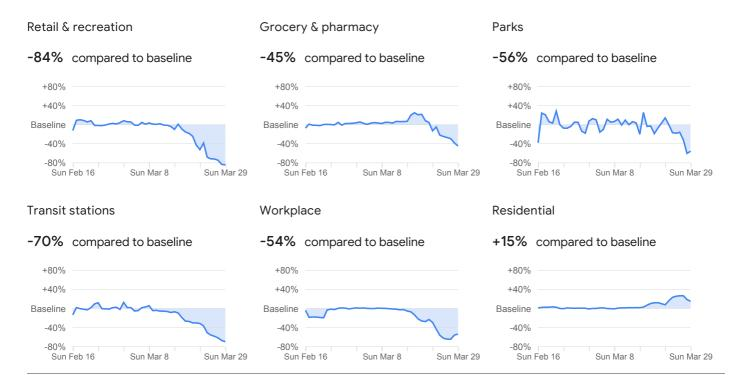
#### West Sussex



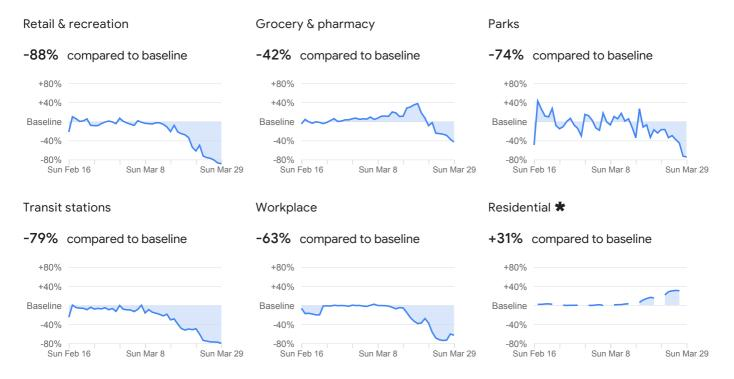
# West Yorkshire



#### Wiltshire

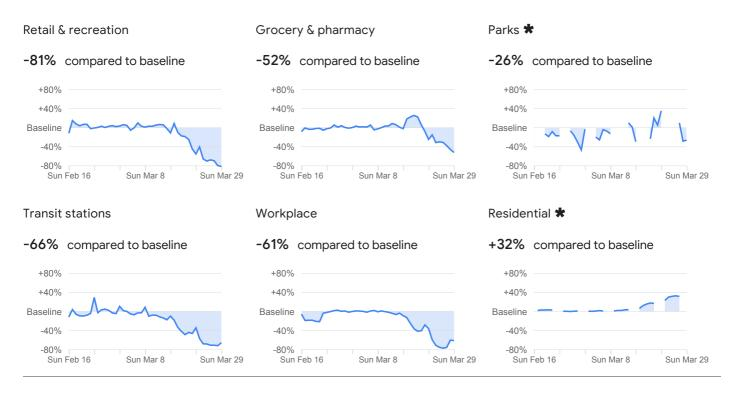


## Windsor and Maidenhead

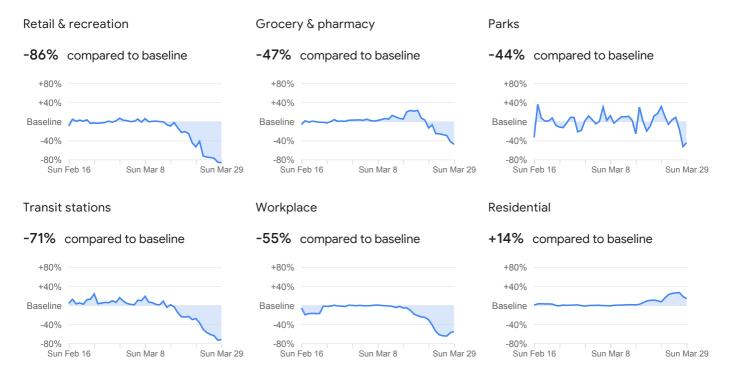


<sup>\*</sup> **Not enough data for this date**: Currently, there is not enough data to provide a complete analysis of this place. Google needs a significant volume of data to generate an aggregated and anonymous view of trends.

## Wokingham

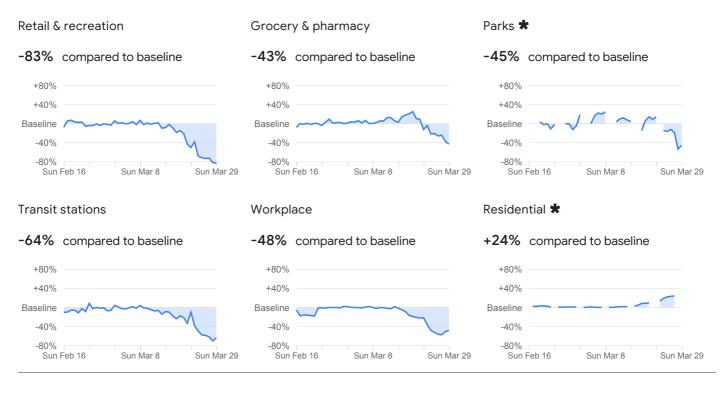


### Worcestershire

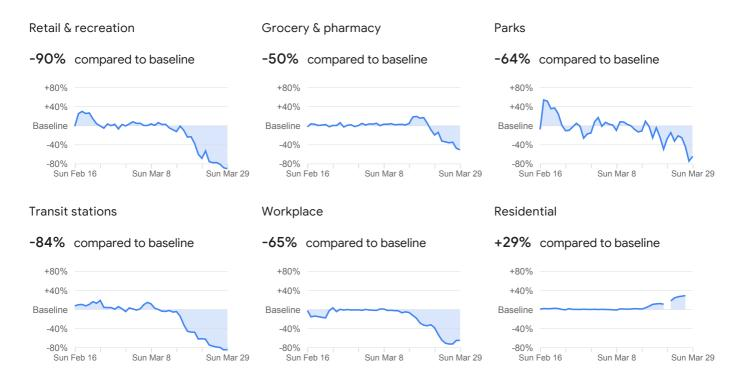


<sup>\*</sup> **Not enough data for this date**: Currently, there is not enough data to provide a complete analysis of this place. Google needs a significant volume of data to generate an aggregated and anonymous view of trends.

# Wrexham Principal Area



### York



<sup>\*</sup> **Not enough data for this date**: Currently, there is not enough data to provide a complete analysis of this place. Google needs a significant volume of data to generate an aggregated and anonymous view of trends.

#### About this data

These reports show how visits and length of stay at different places change compared to a baseline. We calculate these changes using the same kind of aggregated and anonymized data used to show popular times for places in Google Maps.

Changes for each day are compared to a baseline value for that day of the week:

- The baseline is the *median* value, for the corresponding day of the week, during the 5-week period Jan 3-Feb 6, 2020.
- The reports show trends over several weeks with the most recent data representing approximately 2-3 days ago—this is how long it takes to produce the reports.

What data is included in the calculation depends on user settings, connectivity, and whether it meets our privacy threshold. If the privacy threshold isn't met (when somewhere isn't busy enough to ensure anonymity) we don't show a change for the day.

We include categories that are useful to social distancing efforts as well as access to essential services.

We calculate these insights based on data from users who have opted-in to Location History for their Google Account, so the data represents a sample of our users. As with all samples, this may or may not represent the exact behavior of a wider population.

## Preserving privacy

These reports were developed to be helpful while adhering to our stringent privacy protocols and protecting people's privacy. No personally identifiable information, like an individual's location, contacts or movement, is made available at any point.

Insights in these reports are created with aggregated, anonymized sets of data from users who have turned on the Location History setting, which is off by default. People who have Location History turned on can choose to turn it off at any time from their Google Account and can always delete Location History data directly from their Timeline.

These reports are powered by the same world-class anonymization technology that we use in our products every day and that keep your activity data private and secure. These reports use differential privacy, which adds artificial noise to our datasets enabling high quality results without identifying any individual person. These privacy-preserving protections also ensure that the absolute number of visits isn't shared.

To get the latest report, visit google.com/covid19/mobility